

U.S. Department of Homeland Security

United States Coast Guard

LOCAL NOTICE TO MARINERS

District: 9 Week: 44/24

> Issued by: Commander (dpw) Ninth Coast Guard District 1240 East Ninth Street, Cleveland, OH 44199-2060 Telephone: (571) 608-1683

Direct questions about this LNM to the above address.

All distances in this publication are STATUTE MILES unless otherwise noted.*

District Nine Internet Address https://www.atlanticarea.uscg.mil/Our-Organization/District-9/ *District Nine Local Notice to Mariners email Address* D09-DG-District-D9-LocalNoticetoMariners@uscg.mil
** Navigation Information Service watchstander, 24 hours a day at (703) 313-5900 ** **Internet Address** https://www.navcen.uscg.gov/ Light List Reference: Commandant Publication P16502.7, VOL VII, 2023 Edition Coast Pilot Reference: 2024 U.S. Coast Pilot 6 Great Lakes 54th Edition
Coast Pilots, along with corrections are available at: https://nauticalcharts.noaa.gov/publications/coast-pilot/index.html

The Local Notice to Mariners is available on the Internet at https://www.navcen.uscg.gov/local-notices-to-mariners-by-cg-district You will also have links to other government agencies- web pages including the US Army Corps of Engineers and the National Ocean Service.

REPORT DISCREPANCIES IN AIDS TO NAVIGATION TO THE NEAREST COAST GUARD UNIT

The United States Coast Guard Navigation Information Service (NIS), operated by the USCG Navigation Center, is staffed 24 hours a day, 7 days a week. The NIS provides information on the current operational status, effective policies, and general information for GPS and DGPS. The NIS also disseminates Safety Broadcasts (BNM), Local Notice to Mariners (LNM), and the latest Notice Advisory to Navstar Users (NANU). NANU notices can be obtained via email subscription through the USCG Navigation Center website: https://cgls.uscg.mil/mailman/listinfo/nanu. In addition, the NIS investigates all reports of degradation or loss of GPS, DGPS or AIS service. Users are encouraged to report all degradation or loss of radio navigation services to the NIS via any of the following: Phone: (703) 313-5900, mail to: webmaster@smtp.navcen.uscq.mil, or on the internet at: https://www.navcen.uscg.gov

ABBREVIATIONS

A through H

ADRIFT - Buoy Adrift AICW - Atlantic Intracoastal Waterway Al - Alternating B - Buoy BKW - Breakwater

bl - Blast

BNM - Broadcast Notice to Mariner bu - Blue

C - Canadian CHAN - Channel CGD - Coast Guard District

C/O - Cut Off CONT - Contour CRK - Creek CONST - Construction

DAYMK/Daymk - Daymark DBN/Dbn - Daybeacon DBD/DAYBD - Dayboard DEFAC - Defaced DEST - Destroyed DISCON - Discontinued DMGD/DAMGD - Damaged

ec - eclipse EST - Established Aid

ev - every EVAL - Evaluation EXT - Extinguished F - Fixed

I through O

I - Interrupted ICW - Intracoastal Waterway IMCH - Improper Characteristic INL - Inlet

INOP - Not Operating INT - Intensity ISL - Islet Iso - Isophase

kHz - Kilohertz LAT - Latitude LB - Lighted Buoy LBB - Lighted Bell Buoy LHB - Lighted Horn Buoy LGB - Lighted Gong Buoy

LONG - Longitude LNM - Local Notice to Mariners LT - Light

LT CONT - Light Continuous

LTR - Letter

LWB - Lighted Whistle Buoy LWP - Left Watching Properly MHz - Megahertz

MISS/MSNG - Missing Mo - Morse Code

MRASS - Marine Radio Activated Sound Signal

MSLD - Misleading N/C - Not Charted

NGA - National Geospatial-Intelligence Agency

P through Z

PRIV - Private Aid Q - Quick R - Red

RACON - Radar Transponder Beacon

Ra ref - Radar reflector RBN - Radio Beacon REBUILT - Aid Rebuilt RECOVERED - Aid Recovered RED - Red Buoy

REFL - Reflective RRL - Range Rear Light RELIGHTED - Aid Relit

RELOC - Relocated RESET ON STATION - Aid Reset on Station

RFL - Range Front Light

RIV - River

RRASS - Remote Radio Activated Sound Signal

s - seconds SEC - Section SHL - Shoaling si - silent SIG - Signal SND - Sound

SPM - Single Point Mooring Buoy

SS - Sound Signal STA - Station STRUCT - Structure St M - Statute Mile fl - flash Fl - Flashing G - Green

GIWW - Gulf Intracoastal Waterway

HAZ - Hazard to Navigation

HBR - Harbor

HOR - Horizontal Clearance

HT - Height

NO/NUM - Number NOS - National Ocean Service

NW - Notice Writer OBSCU - Obscured OBST - Obstruction OBSTR - Obstruction Oc - Occulting

ODAS - Anchored Oceanographic Data Buoy

TEMP - Temporary Aid Change

TMK - Topmark

TRLB - Temporarily Replaced by Lighted Buoy TRLT - Temporarily Replaced by Light TRUB - Temporarily Replaced by Unlighted Buoy

USACE - Army Corps of Engineers

W - White Y - Yellow

Additional Abbreviations Specific to this LNM Edition:

ADRIFT - Buoy Adrift

AICW - Atlantic Intracoastal Waterway

Al - Alternating

B - Buoy

BKW - Breakwater

bl - Blast

BNM - Broadcast Notice to Mariner

bu - Blue C - Canadian CHAN - Channel

CGD - Coast Guard District

C/O - Cut Off CONT - Contour

CRK - Creek

CONST - Construction

DAYMK/Daymk - Daymark DBN/Dbn - Daybeacon

DBD/DAYBD - Dayboard

DEFAC - Defaced

DEST - Destroyed DISCON - Discontinued

DMGD/DAMGD - Damaged

ec - eclipse

EST - Established Aid

ev - every

EVAL - Evaluation

EXT - Extinguished

F - Fixed

fl - flash Fl - Flashing

G - Green

GIWW - Gulf Intracoastal Waterway

HAZ - Hazard to Navigation

HBR - Harbor I - Interrupted

ICW - Intracoastal Waterway

IMCH - Improper Characteristic

INL - Inlet

INOP - Not Operating

INT - Intensity

ISL - Islet

Iso - Isophase

kHz - Kilohertz

KTZ - KIIOHEI LZ

LAT - Latitude LB - Lighted Buoy

LBB - Lighted Bell Buoy

LHB - Lighted Horn Buoy

LGB - Lighted Gong Buoy

LONG - Longitude

LNM - Local Notice to Mariners

LNM - Local Not LT - Light

LT CONT - Light Continuous

LTR - Letter

LWB - Lighted Whistle Buoy

LWP - Left Watching Properly

MHz - Megahertz

MISS/MSNG - Missing

Mo - Morse Code

MRASS - Marine Radio Activated Sound Signal

MSLD - Misleading

N/C - Not Charted

NGA - National Geospatial Intelligence Agency

NO/NUM - Number

NOS - National Ocean Service

NW - Notice Writer
OBSCU - Obscured
OBST - Obstruction
OBSTRR - Obstruction
PRIV - Private Aid
Q - Quick
R - Red

RACON - Radar Transponder Beacon

Ra ref - Radar reflector RBN - Radio Beacon REBUILT - Aid Rebuilt RECOVERED - Aid Recovered

RED - Red Buoy

RED - Red Buoy REFL - Reflective RRL - Range Rear Light RELIGHTED - Aid Relit RELOC - Relocated

RESET ON STATION - Aid Reset on Station

RFL - Range Front Light

RIV - River

RRASS - Remote Radio Activated

Sound Signal s - seconds SEC - Section SHL - Shoaling

si - silent SIG - Signal

SND - Sound SPM - Single Point Mooring Buoy

SS - Sound Signal STA - Station STRUCT - Structure

St M - Statute Mile

TEMP - Temporary Aid Change

TMK - Topmark

TRLB - Temporarily Replaced by Lighted Buoy

TRLT - Temporarily Replaced by Light

TRUB - Temporarily Replaced by Unlighted Buoy

USACE - Army Corps of Engineers

SECTION I - SPECIAL NOTICES

This section contains information of special concern to the Mariner.

Delay in changes to the USCG Local Notice to Mariners (LNM) and Light Lists

Due to the impact of Hurricane Helene, the U.S. Coast Guard Navigation Center (NAVCEN) will be unable to launch its modernized Local Notices to Mariners (LNMs) and Light List (LL) application on the originally planned date of September 30th.

Please note that, despite this delay, the following resources will continue to be available on the NAVCEN website as planned:

- 1. Weekly Local Notices to Mariners (pdf)
- 2. Light Lists (pdf)
- 3. Daily LNM Discrepancies and Temporary Changes (XML)
- 4. Weekly Light List files (PDF, XML)

We are working diligently to reschedule the app's launch and will provide an update with the new release date as soon as it becomes available.

For questions or comments, you may contact us at navcenwebteam@uscg.mil or via our contact us page (please select "LNMs or Light Lists" from the Subject pull-down menu).

LNM: 40/24

Changes to the USCG Local Notice to Mariners (LNM) and Light Lists

The U.S. Coast Guard Navigation Center announces upcoming changes to the Local Notice to Mariners (LNM) and the Light List, as part of our efforts to modernize and improve the accessibility, accuracy, and overall user experience for mariners and other stakeholders.

What Is Changing?

- 1. Transition From Paper Charts: In January 2025, NOAA will discontinue the production of all paper charts. In alignment with this change, the Coast Guard will transition from using NOAA Paper Chart Numbers and Editions/Dates for disseminating Marine Safety Information (MSI) to using Official Waterway Names.
- 2. How You Will Access LNMs and Light Lists: The LNM and Light List data will now be available in a geospatial format, which will allow you to

visualize information interactively on a map/chart. You can use your mouse wheel or the +/- buttons in the upper left portion of the screen to zoom in or out and navigate to your desired area on the map/chart. Once the area is displayed, you can generate a PDF of the LNM or Light List for that specific area, which you can then save and/or print. Alternatively, you can use a fillable form on our website to select your waterway by name from the Light List and generate the LNM or Light List.

- 3. LNM and Light List Data Refresh Rate: LNM data will be refreshed every fifteen minutes. Light List data will be refreshed every 24 hours. This will give you a much more up-to-date operating picture, designed to enhance your efficiency and improve safety in your area of transit or planned routes.
- 4. Elimination of Weekly Files: Weekly LNMs, Weekly Light List Correction Files, Daily Discrepancy Files, and the Summary of Light List Changes will no longer be published to focus on providing the most up-to-date and accessible format. In the near future, we will also publish an Application Programming Interface (API) for interested parties to access the data externally.

Why Are These Changes Being Made?

The modernization of MSI delivery is designed to improve the U.S. Coast Guard's aid-to ☐ navigation data management and dissemination capabilities. By providing frequent updates, geospatial visualization, and digital access, we hope to achieve our goals of:

- Enhancing Maritime Safety: By delivering the most current and precise information, mariners can make better-informed decisions, reducing the risk of accidents and ensuring safer navigation.
- Improving Accessibility: The shift to geospatial visualization makes it easier for all users, from commercial mariners to recreational boaters, to stay informed.
- Increasing Efficiency: The integration of LNM and Light List data into a geospatial format to simplify the gathering of safety information and facilitate easy route planning.

When Will These Changes Take Effect?

The transition to the modernized LNM and Light List platform (the Navigation Center website) will be completed by Monday, September 30th.

How to Access the New Features?

For any questions or assistance, please visit our Contact Us Page, select 'LNMs or Light Lists' from the Subject dropdown, and submit your inquiry.

Thank you for your continued support as we work to improve the safety and efficiency of maritime navigation.

LNM: 38/24

Cancellation of NOAA Paper and Raster Nautical Charts

The National Oceanic and Atmospheric Administration (NOAA) is undertaking a multi-year program to end production and maintenance of its suite of over 1,000 traditional paper nautical charts and all associated raster chart products and services, including: Print-on-Demand (POD) paper nautical charts, Full-size chart PDF files, BookletChart™ PDF files, NOAA raster navigational charts (NOAA RNC®), the NOAA RNC tile service, and the online RNC viewer.

Six months notice of the intent to cancel a specific chart is provided in a "Last Edition" notice. The final cancellation of a chart is made in a "Canceled" notice. Both types of notices will appear in LNM Section IV, "Chart Correction." A comprehensive list of all canceled NOAA charts is available at: http://www.charts.noaa.gov/MCD/Dole.shtml.

Traditional paper nautical chart production is ending to enable the creation and maintenance of larger scale, more up-to-date, higher quality coverage of NOAA's electronic navigational chart (NOAA ENC®) product. This will significantly enhance the amount of charted detail available to mariners. More information about NOAA's program to sunset traditional paper charts is on the NOAA Coast Survey website at: https://nauticalcharts.noaa.gov/charts/farewell-to-traditional-nautical-charts.html

An online NOAA Custom Chart application at: https://devgis.charttools.noaa.gov/pod is available to create chart images from ENC data, which may then be printed. Notices to Mariners will not be issued for NOAA Custom Charts.

LNM: 04/20

PUBLICATION OF NVIC 03-23 GUIDANCE ON NAVIGATIONAL SAFETY IN AND AROUND OFFSHORE RENEWABLE ENERGY INSTALLATIONS (OREI)

The Coast Guard has published Navigation and Vessel Inspection Circular (NVIC) 03-23: Guidance on Navigational Safety In and Around Offshore Renewable Energy Installations (OREI) to highlight considerations when planning and undertaking voyages in the vicinity of offshore renewable energy installations (OREI) in U.S. waters. The prudent mariner should review and utilize this NVIC to make an informed risk assessment prior to navigating within or in the vicinity of an OREI. Important Maritime Safety Information (MSI) relating to OREIs is distributed by Local or Broadcast Notices to Mariners (LNM or BNM) promulgated by Coast Guard Districts. Marine Safety Information Bulletins (MSIB) released by the local Captain

of the Port (COTP) may be issued to provide supplemental information. Interested parties should contact the Office of Navigation Systems at CGNAV@uscg.mil with any questions or feedback.

LNM: 47/23

MERCHANT MARINER CREDENTIAL

The U.S. Coast Guard announced a new merchant mariner credential (MMC) set to launch on March 1, 2024. This milestone marks the first comprehensive revision of the mariner credential in nearly a decade and is strategically designed to enhance both quality of service and security within the Marine Transportation System (MTS). U.S. Coast Guard Marine Safety Information Bulletin (MSIB) 01-24, New Merchant Mariner Credential Passport Booklet Replacement, has been posted on the DCO's MSIB Site and announced at the National Maritime Center (CG-NMC) Home Page (uscq.mil). Please visit these resources for more information on the credential.

LNM: 09/24

USACE NOTICE TO NAVIGATION INTERESTS

Current Federal Channel conditions, shoaling, and the most recent channel surveys are available at the following Army Corps of Engineers web sites:

Buffalo: http://www.lrb.usace.army.mil/ Detroit: http://www.lre.usace.army.mil/ Chicago: http://www.lrc.usace.army.mil/ Rock Island: http://www.mvr.usace.army.mil/ St. Paul: https://www.mvp.usace.army.mil/

LNM: 28/12

GREAT LAKES - Great Lakes Water Levels

See Enclosure 1

The current and four week expected water level table for the Great Lakes, Connecting Channels and the St. Lawrence River, will be published in Enclosure 1 following SECTION VIII - LIGHT LIST CORRECTIONS of the Local Notice to Mariner or by visiting the link below:

https://www.lre.usace.army.mil/Missions/Great-Lakes-Information/Great-Lakes-Water-Level-Forecast/Connecting-Channels-Forecast/

LNM: 32/20

LAKE ST. CLAIR - St. Clair Cut-off LB "CO" LLNR 8590

The Coast Guard will be temporarily deploying a buoy of reduced size at St. Clair Cut-Off Preferred Channel Lighted Buoy "CO" (LLNR 8590) in Lake St. Clair, MI. The visual and operational radar range of the buoy will be reduced. The lighted signal range will remain unchanged. The temporary change is in response to delays in the permanent buoy's off-season refurbishment. Upon completion, the permanent buoy will be redeployed back on station. All mariners are requested to use caution while transiting the area.

LNM: 15/24

ST. MARYS RIVER - American Canal - Chart 14884

Northeast Pierhead Light (LLNR 14205) The U. S. Army Corps of Engineers will be relocating this light to the top of their new camera tower. As soon as the position and height of the light's new location is confirmed it will be advertised in Section VIII - Light List Corrections of the LNM.

LNM: 10/21

MICHIGAN INLAND ROUTE

Various aids to navigation in the Michigan Inland Route will be repaired and replaced by marine contractors during the advertised period. The aids will be worked from north to south and will be periodically disestablished while servicing vessels are on site. The impacted aids include:

- Cheboygan River Buoy 1 (LLNR 11806) will be replaced with a fixed pile daymark.
- Mullett Lake Lighted Buoy 24 (LLNR 11900) will be replaced with a lighted pile.
- Mullett Lake Lighted Buoy 24A (LLNR 11915) will be replaced with a lighted pile.
- Indian River Buoy 25 (LLNR 11920) will be replaced with a fixed pile daymark.
- Indian River Daybeacon 28 (LLNR 11935).
- Indian River Daybeacon 40 (LLNR 11980).
- Indian River Daybeacon 45 (LLNR 12005).
- Indian River Daybeacon 62 (LLNR 12070).
- Crooked Lake Temporary Buoy 81 (LLNR 12140) will be replaced with a fixed pile daymark.
- Crooked Lake Buoy 82 (LLNR 12145) will be replaced with a fixed pile daymark.
- Crooked Lake Daybeacon 83 (LLNR 12150).
- Crooked Lake Daybeacon 84 (LLNR 12155).
- Crooked Lake Daybeacon 86 (LLNR 12165).
- Crooked Lake Daybeacon 87 (LLNR 12170).

LNM: 39/24

LAKE MICHIGAN - Seul Choix Point

The Coast Guard has received a report of soundings less then charted depth 3.5NM east/southeast of Seul Choix Point at position 45°53′18″N, 085°50′27″W. The area of reduced depth was reported on the east/west Manistique to Lansing Shoal recommended shipping route. Mariners are urged to use caution while transiting the area.

LNM: 06/24

LAKE MICHIGAN - Algoma

Algoma Light 1 (LLNR 20980) will be temporarily disestablished for marine construction operations on the south breakwater in Algoma, WI. A temporary flashing white light will be installed each night on the end of the breakwater to assist mariners in identifying the construction area. The permanent aid's anticipated reinstallation date is July 15th, 2024. Mariners are urged to use caution while transiting the area.

LNM: 26/24

LAKE SUPERIOR - Isle Royale

The Coast Guard has received a report of a partially submerged spar buoy at position 48°05′49″N, 088°44′12″W, on the north shore of Isle Royale just west of Hawk Island. Mariners are urged to use caution while transiting this area.

LNM: 25-24

LAKE SUPERIOR - Keweenaw - Chart 14972

Keweenaw Upper Entrance West Breakwater Light (LLNR 15115) was reported damaged and swept from its location on the breakwall. The approximately 20' metal tower is submerged in vicinity of the breakwater at an unknown position. All mariners are urged to use caution when transiting the area.

LNM: 12/23

SECTION II - DISCREPANCIES

This section lists all reported and corrected discrepancies related to Aids to Navigation in this edition. A discrepancy is a change in the status of an aid to navigation that differs from what is published or charted.

DISCREPANCIES (FEDERAL AIDS)

LLNR	Aid Name	Status	Chart No.	BNM Ref.	LNM St	LNM End
4155	Cleveland Harbor East Basin Channel Lighted Buoy 8	LT EXT		EGL190-24	37/24	
6900	East Outer Channel Lighted Buoy 2	LT IMCH	14820		41/24	
6905	East Outer Channel Lighted Buoy 3	OFF STATION			41/24	
8570	Lake St. Clair Lighted Buoy 30	LT EXT			41/24	
9578	St. Clair Flats Lighted Danger Buoy C	STRUCT MISSING			40/24	
10035	Lake Huron Cut Lighted Buoy 1	OFF STA		D041-24	23/24	
13030	Munuscong Channel (Upbound) Junction Light ML	AIS INOP			21/24	
13070	Munuscong Channel (Upbound) Lighted Buoy 9	AIS INOP			05/24	
13125	Sailors Encampment Channel Lighted Buoy 21	AIS INOP			05/24	
13475	West Neebish Channel (Downbound) Upper Range Rear Light	DAYMK MISSING			36/23	
13645	Sawmill Point Lighted Buoy 22	AIS INOP			05/24	
13695	Moon Island Lighted Buoy 13	AIS INOP			05/24	
13955	Upper Nicolet Range Front Light	DAYMK MISSING			21/24	
13960	Upper Nicolet Range Rear Light	DAYMK MISSING		NGL004-24	26/23	
14050	Six Mile Point Range Rear Light	DAYMK MISSING		S079-23	10/21	
14495	Gros Cap Reefs Light (C)	LT IMCH			39/24	
14880	Keweenaw Waterway Light 25	STRUCT DEST/TRLB		NGL047-24	19/24	
15115	Keweenaw Upper Entrance West Breakwater Light	STRUCT DEST		S015-23	02/23	

15840 Duluth Harbor Breakwater Isolated MISSING 29/24 Danger Buoy
17210 Canoe Channel Daybeacon 8 STRUCT DEST/TRUB 23/22

DISCREPANCIES (FEDERAL AIDS) CORRECTED

LLNR	Aid Name	Status	Chart No.	BNM Ref.	LNM St	LNM End
100	St. Lawrence Seaway Lighted Buoy 17	WATCHING PROPERLY			42/24	44/24
810	Galop Island East Range Front Light	WATCHING PROPERLY			41/24	45/24
865	St. Lawrence Seaway Lighted Buoy 127	WATCHING PROPERLY			43/24	45/24
1400	Point Vivian Leading Light	WATCHING PROPERLY			42/24	45/24
7170	Grosse Ile South Channel Range Rear Light	WATCHING PROPERLY			43/24	45/24
9745	Russell Island Shoal Lighted Buoy RI	RELIGHTED			41/24	44/24
9790	Marine City Shoal Lighted Buoy 40	WATCHING PROPERLY			44/24	46/24
10575	Saginaw Bay Channel Lighted Buoy 2	RELIGHTED			40/24	45/24
10760	Essexville Range Front Light	RELIGHTED			43/24	45/24
10765	Essexville Range Rear Light	RELIGHTED			43/24	45/24
13065	Munuscong Channel (Upbound) Lighted Buoy 8	WATCHING PROPERLY			42/24	44/24
14020	Frechette Point Range Rear Light	WATCHING PROPERLY			41/24	44/24

DISCREPANCIES (PRIVATE AIDS)

LLNR	Aid Name	Status	Chart No.	BNM Ref.	LNM St	LNM End
90	Aluminum Foundry Water Intake Buoy	MISSING	14761		41/24	
336.1	Lake St. Lawrence Yacht Club Channel	DAYMK IMCH	14762		41/24	
336.15	Buoy 1 Lake St. Lawrence Yacht Club Channel Buoy 2	DAYMK IMCH	14762		41/24	
336.2	Lake St. Lawrence Yacht Club Channel Buoy 3	DAYMK IMCH	14762		41/24	
336.25	Lake St. Lawrence Yacht Club Channel Buoy 4	DAYMK IMCH	14762		41/24	
336.3	Lake St. Lawrence Yacht Club Channel Buoy 5	DAYMK IMCH	14762		41/24	
336.35	Lake St. Lawrence Yacht Club Channel Buoy 6	DAYMK IMCH	14762		41/24	
336.4	Lake St. Lawrence Yacht Club Channel Buov 7	DAYMK IMCH	14762		41/24	
336.55	Lake St. Lawrence Yacht Club Channel Buoy 10	DAYMK IMCH	14762		41/24	
336.6	Lake St. Lawrence Yacht Club Channel Buoy 11	DAYMK IMCH	14762		41/24	
336.65	Lake St. Lawrence Yacht Club Channel Buoy 12	DAYMK IMCH	14762		41/24	
1930	Black River Bay Buoy 10	OFF STA			38/24	
2343.2	Braddock Bay Light 2	LT EXT			41/24	
2343.2	Braddock Bay Light 2	LT IMCH			41/24	
2343.3	Braddock Bay Light 3	LT EXT			41/24	
2343.4	Braddock Bay Light 4	LT EXT			41/24	
2343.5	Braddock Bay Light 5	LT EXT			41/24	
2343.6	Braddock Bay Light 6	LT IMCH			41/24	
2362	Eagle Creek Marina Entrance Light 3	STRUCT MISSING			41/24	
2363	Eagle Creek Marina Entrance Light 4	STRUCT MISSING			41/24	
3070	Beaver Island State Park West Bulkhead Light	LT IMCH			41/24	
3105	Erie County Water Authority Lighted Intake Buoy ECWA	LT IMCH			41/24	
3165	Tonawanda Intake Crib Light	DBD DMGD			41/24	

3185 3292 3295	North Tonawanda Intake Crib Light Niagara Falls Intake Crib Light Niagara Falls Transmission Line Light B Buckhorn Island Dike Light 2	LT IMCH LT EXT LT EXT		41/24 41/24
	Niagara Falls Transmission Line Light B			41/24
3295		LT EXT		
	Buckhorn Island Dike Light 2			41/24
3310		LT IMCH		41/24
3315	Buckhorn Island Dike Light 3	LT IMCH		41/24
3335	Big Six Mile Creek Light	DBD DMGD		41/24
3920	Mentor Harbor Light 3	DBD DEST		41/24
4950	Battery Park Marina South Entrance	LT EXT		40/24
4965	Light Sandusky Yacht Club Light 2	LT EXT	D027-24	18/24
5247	Johnson Island Light 1	LT EXT		36/24
6015	Cooley Canal Front Range Light	STRUCT DEST		36/24
6025	Toledo Water Works Intake Crib Lights	LT EXT	D034-24	20/24
8892	ACOE LKSTC Water Sensor Buoy 1	MISSING	D059-24	26/24
8905	St. Clair Municipal Park Entrance Buoy 1	MISSING		24/24
8910	St. Clair Municipal Park Entrance Buoy 2	OFF STA		34/24
8915	St. Clair Municipal Park Entrance Buoy 3	OFF STA		34/24
8920	St. Clair Municipal Park Entrance Buoy 4	OFF STA		34/24
8950	Black Creek Buoy 3	MISSING		34/24
19860	Filtration Plant Breakwater South End Light	LT EXT		23/24
19865	3	LT EXT		23/24
19931	Thirty-First Street Jetty Danger Lighted Buoy A	MISSING		23/24
19932	•	MISSING		23/24
19933	,	MISSING		23/24
19934	,	LT EXT		23/24
20470	Racine Launch Basin Entrance Light	LT EXT		22/24
20490	Racine East Harbor Entrance Light 2	LT EXT		28/24
20545	Racine Harbor Light 13	LT EXT		22/24
20681	Lakeshore State Park Entrance Lt 1	LT EXT	M116-24	21/24
20700	Milwaukee City South Pier No. 2 South Light	LT EXT	M165-24	24/24
20729		MISSING		21/24
20730		MISSING		21/24
21405	Light	LT IMCH	M199-24	27/24
22015	Oconto Harbor North Pierhead Light 2	LT EXT		39/24

DISCREPANCIES (PRIVATE AIDS) CORRECTED

LLNR	Aid Name	Status	Chart No.	BNM Ref.	LNM St	LNM End
2220	Pultneyville Yacht Club Light	WATCHING PROPERLY			41/24	44/24
2245	Pultneyville Entrance Lighted Buoy 3	WATCHING PROPERLY			41/24	44/24
4030	Cleveland Waterworks Intake Crib Light	WATCHING PROPERLY			42/24	44/24
4030	Cleveland Waterworks Intake Crib Light	WATCHING PROPERLY			42/24	44/24
4256	Cashelmara Jetty Light	WATCHING PROPERLY			42/24	44/24
4256	Cashelmara Jetty Light	WATCHING PROPERLY			42/24	44/24
4300	Sheffield Lake Light 1	WATCHING PROPERLY			41/24	44/24
4301	Sheffield Lake Light 2	WATCHING PROPERLY			41/24	44/24

PLATFORM DISCREPANCIES

Name Status Position BNM Ref. LNM St LNM End

None

PLATFORM DISCREPANCIES CORRECTED

Name Status Position BNM Ref. LNM St LNM End

None

SECTION III - TEMPORARY CHANGES and TEMPORARY CHANGES CORRECTED

This section contains temporary changes and corrections to Aids to Navigation for this edition. When charted aids are temporarily relocated for dredging, testing, evaluation, or marking an obstruction, a temporary correction shall be listed in Section IV giving the new position.

TEMPORARY CHANGES

LLNR	Aid Name	Status	Chart No.	BNM Ref.	LNM St	LNM End
2105	Oswego Harbor West Channel Light 2	TRLB	14786		17/19	
9690	Grande Pointe Light 23	TRLT			47/20	
13710	West Neebish Channel (Downbound) Lighted Buoy 10	DISCONTINUED FOR DREDGING			32/24	
14540	Little Lake Harbor Light 2	DISCONTINUED FOR DREDGING			47/22	
15220	Ontonagon Harbor East Breakwater Light	DISCONTINUED			02/22	
16963	Driftwood Point Light	DISCONTINUED			45/20	
20980	Algoma Light 1	DISCONTINUED			25/24	
14540 15220 16963	Lighted Buoy 10 Little Lake Harbor Light 2 Ontonagon Harbor East Breakwater Light Driftwood Point Light	DISCONTINUED FOR DREDGING DISCONTINUED DISCONTINUED			47/22 02/22 45/20	

TEMPORARY CHANGES CORRECTED

LLNR Aid Name Status Chart No. BNM Ref. LNM St LNM End

None

PLATFORM TEMPORARY CHANGES

Name Status Position BNM Ref. LNM St LNM End

None

PLATFORM TEMPORARY CHANGES CORRECTED

Name Status Position BNM Ref. LNM St LNM End

None

SECTION IV - CHART CORRECTIONS

This section contains corrections to federally and privately maintained Aids to Navigation, as well as NOS corrections.

This section contains corrective actions affecting chart(s). Corrections appear numerically by chart number, and pertain to that chart only. It is up to the mariner to decide which chart(s) are to be corrected. The following example explains individual elements of a typical chart correction. Last Local Notice Source of Chart Chart Edition Horizontal Current Local Number Edition Date to Mariners Datum Reference Correction Notice to Mariners 12327 19-APR-97 Last LNM: 26/97 91st Ed. **NAD 83** 27/97 Chart Title: NY-NJ-NEW YORK HARBOR - RARITAN RIVER Main Panel 2245 NEW YORK HARBOR CGD01 NATIONAL DOCK CHANNEL BUOY 3 (Temp) ADD at 40-41-09.001N 074-02-48.001W - 1 Green can Object of Corrective Corrective Position Action Action (Temp) indicates that the chart correction action is temporary in nature. Courses and bearings are given in degrees clockwise from 000 true. Bearings of light sectors are toward the light from seaward. The nominal range of lights is expressed in nautical miles (NM) unless otherwise noted. 14786 15th Ed. 44/24 01-SEP-18 Last LNM: 40/17 **NAD 83** ChartTitle: SMALL-CRAFT BOOK CHART New York State Canal System (book of 61 Charts) Main Panel 1100 OSWEGO RIVER - MINETTO - -. Page/Side: -NOS LAST EDITION No new editions of chart 14786 will be published. It will be canceled on 04-Dec-24. Comparable or larger scale Electronic Navigational Chart (ENC) coverage is available. See "Cancellation of NOAA Paper and Raster Nautical Charts" in Section I of this LNM for details. A list of all canceled NOAA charts is at https://www.charts.noaa.gov/MCD/Dole.shtml. 14800 44/24 10th Ed. 01-SFP-05 Last LNM: 33/13 NAD 83 ChartTitle: Lake Ontario (Metric) Main Panel 1112 LAKE ONTARIO. Page/Side: N/A NOS LAST EDITION No new editions of chart 14800 will be published. It will be canceled on 30-Oct-24. Comparable or larger scale Electronic Navigational Chart (ENC) coverage is available. See "Cancellation of NOAA Paper and Raster Nautical Charts" in Section I of this LNM for details. A list of all canceled NOAA charts is at https://www.charts.noaa.gov/MCD/Dole.shtml. 14820 22nd Ed. 44/24 01-MAY-20 Last LNM: 48/19 **NAD 83** ChartTitle: Lake Erie Main Panel 1134 LAKE ERIE - -. Page/Side: -NOS LAST EDITION No new editions of chart 14820 will be published. It will be canceled on 30-Oct-24. Comparable or larger scale Electronic Navigational Chart (ENC) coverage is available. See "Cancellation of NOAA Paper and Raster Nautical Charts" in Section I of this LNM for details. A list of all canceled NOAA charts is at https://www.charts.noaa.gov/MCD/Dole.shtml. 14860 37th Ed. 44/24 01-MAY-16 Last LNM: 19/22 **NAD 83** ChartTitle: Lake Huron Main Panel 1312 LAKE HURON. Page/Side: A NOS LAST EDITION No new editions of chart 14860 will be published. It will be canceled on 30-Oct-24. Comparable or larger scale Electronic Navigational Chart (ENC) coverage is available. See "Cancellation of NOAA Paper and Raster Nautical Charts" in Section I of this LNM for details. A list of all canceled NOAA charts is at https://www.charts.noaa.gov/MCD/Dole.shtml. 44/24 14901 18th Ed. 01-AUG-20 Last LNM: 19/22 **NAD 83** ChartTitle: Lake Michigan (Mercator Projection) Main Panel 1361 LAKE MICHIGAN - -. Page/Side: -NOS LAST EDITION No new editions of chart 14901 will be published. It will be canceled on 30-Oct-24. Comparable or larger scale Electronic Navigational Chart (ENC) coverage is available. See "Cancellation of NOAA Paper and Raster Nautical Charts" in Section I of this LNM for details. A list of all canceled NOAA charts is at https://www.charts.noaa.gov/MCD/Dole.shtml. 14902 Last LNM: 19/22 32nd Ed. 01-NOV-20 44/24 **NAD 83** ChartTitle: North end of Lake Michigan, including Green Bay

Main Panel 1362 NORTH END OF LAKE MICHIGAN INCLUDING GREEN BAY - -. Page/Side: -

NOS

NOS

LAST EDITION No new editions of chart 14902 will be published. It will be canceled on 30-Oct-24. Comparable or larger scale Electronic Navigational Chart

(ENC) coverage is available. See "Cancellation of NOAA Paper and Raster Nautical Charts" in Section I of this LNM for details. A list of all canceled NOAA charts is at https://www.charts.noaa.gov/MCD/Dole.shtml.

14961 13th Ed. 01-FEB-16 Last LNM: 36/19 NAD 83 44/24

ChartTitle: Lake Superior (Mercator Projection)

Main Panel 1499 LAKE SUPERIOR. Page/Side: A

LAST EDITION No new editions of chart 14961 will be published. It will be canceled on

30-Oct-24. Comparable or larger scale Electronic Navigational Chart (ENC) coverage is available. See "Cancellation of NOAA Paper and Raster Nautical Charts" in Section I of this LNM for details. A list of all canceled NOAA charts is at https://www.charts.noaa.gov/MCD/Dole.shtml.

SECTION V - ADVANCE NOTICES

This section contains advance notice of approved projects, changes to aids to navigation, or upcoming temporary changes such as dredging, etc.

Mariners are advised to use caution while transiting these areas.

SUMMARY OF ADVANCED APPROVED PROJECTS

Approved Project(s)
None

Project Date
Ref. LNM

Advance Notice(s)

LAKE MICHIGAN - Green Bay - Cedar River

The Coast Guard is evaluating the redesign of the entrance channel at the Cedar River in Western Green Bay, WI. The number of aids to navigation in the channel will be reduced from eleven to seven. The remaining aids will be renamed in order to better identify progression through the channel. The following list of changes is being proposed:

- Cedar River Entrance Lighted Buoy 1 will remain unchanged.
- Cedar River Buoy 4 will be renamed Cedar River Lighted Buoy 2, and the previously unlighted buoy will be lit with a flashing red light.
- Cedar River Buoy 3 will remain unchanged.
- Cedar River Buoy 5 will be permanently disestablished.
- Cedar River Buoy 6 will be permanently disestablished.
- Cedar River Buoy 9 will be renamed Cedar River Buoy 5.
- Cedar River Buoy 10 will be renamed Cedar River Buoy 4.
- Cedar River Buoy 11 will be permanently disestablished.
- Cedar River Buoy 12 will be permanently disestablished.
- Cedar River Light 2 will be renamed Cedar River East Pierhead Light. The operation of the light and daymarks will remain unchanged.
- Cedar River Pierhead Light will be renamed Cedar River West Pierhead Light. The operation of the light and daymarks will remain unchanged.

Anticipated changes would take place in spring of 2025 during the seasonal establishment of the waterway.

LNM: 31/24

LAKE OF THE WOODS - Oak Island

The Coast Guard is changing the operation of the floating aids in vicinity of Oak Island, Little Traverse Bay in Lake of the Woods, MN.

-Oak Island Buoy 2 (LLNR 16977) will be renamed Oak Island Lighted Buoy 2, and the previously unlighted buoy will be lit with a flashing red light. The characteristics of the light will be FI R 4s. The buoy will be relocated to position 49°18′28″N, 094°49′30″W in order to mark best water.

-Oak Island Buoy 4 (LLNR 16976) will be permanently disestablished.

Mariners are urged to use caution while transiting the area.

LNM: 38/24

SECTION VI - PROPOSED CHANGES

Periodically, the Coast Guard evaluates its system of aids to navigation to determine whether the conditions for which the aids to navigation were established have changed. When changes occur, the feasibility of improving, relocating, replacing, or discontinuing aids are considered. This section contains notice(s) of non-approved, proposed projects open for comment. SPECIAL NOTE: Mariners are requested to respond in writing to the District office unless otherwise noted (see banner page for address).

PROPOSED WATERWAY PROJECTS OPEN FOR PUBLIC COMMENT

Proposed Project(s) <u>Closing</u> <u>Docket No.</u> <u>Ref. LNM</u>

None

Page 11 of 16 Coast Guard District 9

Proposed Change Notice(s)

LAKE ERIE - Black Rock Canal

The Coast Guard is considering permanently relocating Black Rock Canal Lighted Buoy 13 (LLNR 2845) to position 42°53′54.996N, 078°54′12.009″W, or 175 yards north of its current position. The relocation is to better mark the western edge of the canal following the disestablishment of Black Rock Light 15.

LNM: 44/24

For any comments or questions on these proposed changes please contact:

The Ninth District Aids to Navigation manager at Brian D. Hawkins 2@uscg. mil or call (206) 815-0913.

LNM: 30/13

SECTION VII - GENERAL

This section contains information of general concern to the Mariners. Mariners are advised to use caution while transiting these areas.

Waterways Analysis and Management System

The Ninth Coast Guard District will be reviewing the following waterways thoughout the Great Lakes Region. The study focuses primarily on aids to navigation in the waterway. Public comments are an important tool in this process so that we can provide the adequate markings and the right mix of signals to a waterway for safe navigation. Comments on the below listed waterways can be sent to Brian.D.Hawkins2@uscq.mil or by calling (206) 815-0913. You may also complete the survey attached to the Local Notice to Mariner and either email it or mail it to: Commander (dpw), Ninth Coast Guard District, 1240 East Ninth St., Cleveland, Ohio 44199.

The following waterways will be evaluated for the duration of calendar year 2024 and will be accepting comment until 31Dec2024:

Sackets Harbor (LLNR 1755-2024.9) Buffalo Harbor/Black Rock Canal (LLNR 2665-3360) **Dunkirk Harbor** (LLNR 3365-3492) Èrie Harbor (LLNR 3495-3696) Conneaut Harbor (LLNR 3700-3735) Àshtabula Harbor (LLNR 3740-3830) Fairport Harbor (LLNR 3835-3955)

LNM: 11/24

GREAT LAKES - Marine Events

Marine events such as races, parades, regattas, and fireworks displays are frequently held in the Great Lakes region. Advance information on specific events is contained in enclosure (2) of this publication. The public is reminded to listen to the local broadcast notice to mariners for the most up-to-date information on a marine event. Mariners are advised that some events may require temporary aids to navigation that are not displayed on a chart or in the Light List, and that they should exercise additional caution while operating in the vicinity of a scheduled marine event.

LNM: 24/13

LAKE ONTARIO - Little Sodus Bay - Chart 14800

There is an uncharted breakwall along the shore extending from the west side of Little Sodus Bay entrance to the boat ramp of West Barrier Bar County Park. The breakwall is unmarked and unlit. Visibility of the breakwall may be impacted due to high water. All mariners are requested to transit the area with caution.

LNM: 19/23

LAKE ONTARIO - Crescent Beach Breakwater

A series of breakwater barriers are being constructed in Lake Ontario near Crescent Beach, to the east of Sodus Point, NY. Work will be conducted from 01 April 2024, to 30 November 2024 between the hours of 0500 to 2000. Hours are dependent on weather conditions. Construction vessels can be hailed on VHF Channel 16. Inquiries related to the project can be directed to Mr. Glenn Roet at (315) 575-6091. All mariners are advised to stay clear of workboats, barges, floating or submerged equipment in the operational work area between floating navigation buoys detailed below and the shoreline.

1 N43°16'21.77817" W76°57'52.20335'

2 N43°16'20.93870" W76°57'46.38712"

3 N43°16'20.17974" W76°57'41.15137" 4 N43°16'19.26083" W76°57'36.11887"

5 N43°16'17.99008" W76°57'30.33037" 6 N43°16'16.95743" W76°57'25.59050"

11 N43°16'26.91154" W76°56'44.64137"

12 N43°16'29.34557" W76°56'39.60362"

13 N43°16'31.87966" W76°56'34.99165"

14 N43°16'33.90231" W76°56'31.32131"

Page 12 of 16 Coast Guard District 9

LNM: 44/24 30 October 2024

LNM: 14/24

LAKE ONTARIO - Oswego Harbor

From 13 Sep 2024 to 31 Oct 2024 Dean Marine and Excavating wil be conducting breakwall repair in Oswego Harbor. Hours of operation are from 0630 to 1900 7 days a week. All mariners are requested totransit the area with caution.

LNM: 38/24

LAKE ERIE - Black Rock Lock

From 15 Oct 2024 to 13 DEC 2024 The U.S. Army Corps of Engineers Buffalo District will be conducting marine drilling operations inside the lock chamber. Hours of operation are from 0700 to 1900 Monday through Friday. Lockage times will vary daily. Black Rock Lock can be reached on VHF 16. All mariners are advised to coordinate their transit with the Lockmaster.

LNM: 42/24

LAKE ERIE - OH - Ashtabula Harbor - Chart 14836

A submerged breakwater was constructed in Ashtabula harbor. It is connected to the existing East Breakwater. The submerged breakwater is connected to the East Breakwater at the first angle point of the East Breakwater, as entering the harbor, from the lake. All elevations referenced are referred to Low Water Datum (LWD), IGLD 1985.

The center line of the submerged breakwater approximately follows the same azimuth as the first segment of the East Breakwater, in a south easterly direction, for approximately 1000', then slightly bends to the east for another two segments, for approximately 500'.

The first 1000' (Area "A") has a crest design height of -2.0' with a crest width of 9', and a footprint of approximately 150', with the next 100' transitioning to the dimensions in the next item.

The final 400 (Area "B") has a crest height of -5.0', with a crest width of 9', and a footprint of approximately 50'.

The coordinates, in decimal degrees, are as follows:

- 1. 41.918447801N 80.790362308W
- 2. 41.916367139N 80.788014301W
- 3. 41.916189406N 80.787730327W
- 4. 41.916026216N 80.787424318W
- 5. 41.915640784N 80.786454826W
- 6. 41.916242815N 80.783904852W

All mariners are requested to transit the area with caution.

LNM: 17/23

LAKE ERIE - Cuyahoga River

There will be a safety zone in effect on certain navigable waters of the Cuyahoga River in Cleveland, Ohio for Dive/Salvage/Heavy Equipment Training Operations within a 300-foot radius of the Diver Down flag(s) located in the following approximate position: 41-28.916 N 081-40.567 W. This safety zone encompasses the approximate area from the St. Mary's Cement Cleveland Terminal to south of the Universal Oil property located at 265 Jefferson Avenue Cleveland, Ohio. The safety zone will be in effect on October 29, 2024, from 08:30 a.m. to 1:30 p.m. (local). All mariners are advised not to enter the safety zone without the approval of the Coast Guard via VHF channel 16.

LNM: 42/24

LAKE ERIE - Cleveland Harbor - Chart 14839

Submerged obstructions were reported and confirmed in location 41° 29.380′ N, 081° 41.906′ W (NAD83) on the Cuyahoga river's left descending bank just east of the Columbus Road Bridge. The USACE completed a hydrological survey on 07 December 2023, which identified four obstructions on the river's bottom believed to be sections of steel corrugated bulkhead originating from a nearby retaining wall. The failed sections settled at the bottom of the river approximately 20 feet into the navigational channel and were measured to be between 18-21 feet from the water's surface. Marines may contact the Sector Eastern Great Lakes Command Center with any questions by phone at 716-843-9596. The most current USACE Hydrographic Survey data can be found on their website here: Buffalo District Maps and Charts (army.mil). All mariners are requested to transit the area with extreme caution.

LNM: 51/23

LAKE ERIE- Rocky River

Shoaling has been reported at the mouth of the Rocky River and throughout its entirety, exceeding 5 feet above low water datum inside the main channel. Of major note, the turning basin located at the mouth of the river on the west bank measures in areas at less than one foot. The latest U.S. Army Corps of Engineers hydrological survey can be found online via links above. All mariners are requested to transit the area with caution.

LNM: 08/24

LAKE ERIE - Vermilion River

From 12 Aug 2024 to 3 Nov 2024 Michels Construction will be performing Diving Inspection and Sheet Pile wall construction in the Vermilion River between Erie Lagoon and Vermilion Municipal docks, along the shores of Wakefield MetroPark. Operations will be 10 hours a day, 6 days a week. All mariners are requested to transit the area with caution.

LNM: 32/24

LAKE ERIE - Maumee River

From 08 Jan 2024 to 31 Oct 2025 Mark Haynes Construction will be conducting island restoration of the Clark and Delaware/Horseshoe islands on the Maumee River near river mile 9. Hours of operation are from 0700 to 1700 Monday to Thursday. Two temporary causeways are constructed between the shore and islands that block the side channel at the following locations.

1. Immediately downstream of the Maumee River Yacht Club.

2. Walbridge Park Boat launch.

Boaters entering the river should fallow alternate routes marked by temporary buoys. For more information, please visit:

Page 13 of 16 Coast Guard District 9

LAKE ERIE - Maumee River

https://www.toledoport.org/projects/clark-and-delawarehorseshoe-islands-restoration-projects/

LNM: 08/24

LAKE HURON - Bay City

From 5 Sep 2024 to 15 November 24 Ryba Marine will be conducting maintenace dredging in the Saginaw River. Hours of operation are 24 hours a day 7 days a week. Tug Kathy Lynn can be contacted on VHF channels 13 and 16. All mariners are requested to transit the area with caution.

LNM: 35/24

LAKE MICHIGAN - Traverse City

Michigan Technical Institute will be operating an autonomous surface vessel in the vacinity of the Great Lakes Maritime Academy. The * meter long vessel will have a chase boat on scene maintaining direct visual supervision during operation. Questions or concerns can be directed to TRAVIS WHITE, MICHIGAN TECHNICAL INSTITUTE RESEARCH ENGINEER, 906-748-1353.

LNM: 37/24

LAKE MICHIGAN - New Buffalo Harbor - Chart 14905

Shoaling has been reported near the middle of the channel immediately inside the break wall in New Buffalo Harbor, MI. The actual water depth is currently significantly below the charted depth. Mariners are urged to use caution when transiting the area. For further details, contact Sector Lake Michigan at (414) 747-7182 or VHF channel 16.

LNM: 15/22

LAKE MICHIGAN - Port Sheldon - Chart 14932

Shoaling has been reported near Pigeon Lake at the Port Sheldon entrance. The actual water depth is currently significantly below the charted depth. Mariners are urged to use caution when transiting the area. For further details, contact Sector Lake Michigan at (414) 747-7182 or VHF channel 16.

LNM: 15/23

LAKE MICHIGAN - Manistee

Shoaling has been reported in Lake Manistee in position 44-15.41N, 086-18.76W. All mariners are requested to transit the area with caution. For further details, contact Sector Lake Michigan at (414) 747-7182 or VHF channel 16.

LNM: 15/24

LAKE MICHIGAN - Muskegon Channel - Chart 14906

The Coast Guard has received reports that the depths at the entrance to Muskegon Lake are less than the charted depths. All mariners are requested to transit the area with caution.

LNM: 17/23

LAKE MICHIGAN - Holland Inner

From 01 Oct 2024 to 30 Nov 2024 the King Company will be dredging the Holland Inner Harbor. Hours of operation are 24 hours a day 7 days a week. Submerged dredge pipe will lie on the lake floor, marked by orange round buoys every 500 feet. (2) white buoys will be seen North and South of the dredge. The white buoys indicate winch anchor locations. The disposal is in the city's CDF upriver from the federal channel. The primary contact will be the Superintendent Joseph Martin. His cell number is listed below. During rough seas, our pipe pontoon will be floating outside of the channel. It is bright yellow, 25′x8′x6′ and has (2) flashing lights on each end that come on at night. From N. River Ave. Bridge to the west, a floating pipe will be utilized to make it upriver to the placement area. This pipe will also be marked every 500′ with orange buoys.

LNM: 38/24

LAKE MICHIGAN - Gary Indiana

From 5 June 2024 to 30 Oct 2024 Geodynamics, an NV5 Company will be conducting hydrographic survey in support of nautical chart updates. The survey area has nearshore work off Gary, In, Michigan City, In, ~4-8 nmi work off Highland Park, IL, and further offshore work ~9-20 nmi offshore of Chicago, IL. Surveys will be conducted 24 hours a day, 7 days a week, on the RV Substantial and 12 hours a day, 7 days a week on the RV Benthos. The RV Benthos is a 30 ft Armstrong aluminum catamaran survey vessel operating multibeam sonar. Provide ½ nautical mile distance when possible. Mariners are urged to transit at their slowest safe speed in the vicinity of the survey vessels to minimize wake. All survey vessels have AIS and will monitor VHF channels 16/13.

LNM: 22/24

LAKE MICHIGAN - Calumet River

From 07 Oct 2024 to 30 Dec 2024 Roen Salvage will be installing scour stone placement near the Thomas J O'Brien Lock from 0600 to 1800 7 days a week. The crane-barge Derrick 3 will also monitor channel 7. Work will be occurring in front of the TJ O'Brien lock. Commercial traffic will need to provide 30-60 minutes notice for passage. Recreational traffic shall stay clear and navigate around operations at a safe distance. When construction activities are paused, construction equipment will be moored east of the TJ O'Brien Lock outside of the channel.

NM: 40/24

LAKE MICHIGAN - Indiana Harbor Canal

There is an obstruction on the south side of the Federal channel at the Indiana Harbor Canal in East Chicago, Indiana at the location of the former Canal St. bridge.

LNM: 16/24

LAKE MICHIGAN - Indiana Harbor Canal

From 3 Sep 2024 to 15 Dec 2024 Roen Salvage will be conducting dredging. Hours of operation are 24 hours a day 7 days a week. Tug David R.

Page 14 of 16 Coast Guard District 9

LNM: 44/24 30 October 2024

LAKE MICHIGAN - Indiana Harbor Canal

Schanock can be contacted on Vhf channels 7 and 16. All mariners are requested to transit the area with caution.

LNM: 35/24

LAKE MICHIGAN - Burns Small Boat Channel

From 01 Nov 2024 to 15 Dec 2024 Dredging Burns Small Boat Harbor Channel. Our submerged dredge pipe will lie on the lake floor, marked by orange round buoys every 500 feet. (2) white buoys will be seen North and South of the dredge. The white buoys indicate winch anchor locations. The disposal is to the south of the channel mouth and at minimum 300' from the beach. (2) bright bright yellow pontoon will mark the placement area and dredging area. They are 25'x8'x6' and have (2) flashing lights on each end that come on at night. The primary contact will be the Superintendent Robert Lister. His cell number is listed below. During rough seas, our yellow pontoons will be floating just outside of the channel.

LNM: 42/24

LAKE MICHIGAN - Sheboygan River - Chart 14922

Shoaling has been reported in entrance of the Sheboygan River in the vicinity of 43-44.928N, 087-42.170W AND 43-44.936N, 087-42.110W. The actual water depth is currently significantly below the charted depth. Mariners are urged to use caution when transiting the area. For further details, contact Sector Lake Michigan at (414) 747-7182 or VHF channel 16.

LNM: 24/22

Lake Michigan - Milwaukee River

From 5 Aug 2024 to 5 Nov 2024 Coleman Engineering will be conducting sediment sampling and borings in the Milwaukee River from North Ave Dam south confluence, Menominee River east to confluence, KK River from W. Becher St east and North to confluence, and Inner/Outer Harbor. Hours of operation are from 0700 to 1800 Monday thru Friday. All mariners are requested to transit the area with caution.

INM: 31/24

LAKE MICHIGAN - Milwaukee

From 01 Aug 2024 to 31 Dec 2024 Great Lakes Dock and Material will be conducting South Shore breakwater repair. Hours of operation are 24 hours a day 7 days a week. Barge Justin Avery, Tug George F. Bailey and Tug Fischer Hayden can be contacted on VHF channels 16 and 18. Mariners should use extreme caution when transiting the area and maintain 25ft from equipment and work area. (4) danger buoys will outline the work area on the landside of the existing breakwater. Do Not Enter Work Area. Please have positive contact with equipment, marine equipment will be located near the south shore breakwater – North Section in Lake Michigan. The work areas are directly east of South Shore Yacht Club. Equipment includes crane barge, excavators, material barges and tug boats.

LNM: 35/24

LAKE MICHIGAN - Green Bay

From 3 Sep 2024 to 31 Oct 2024 the King Company will be conducting hydraulic dredging in Green Bay Channel. Hours of operation are 24 hours a day 7 days a week. Dredge BuxtonII can be contacted on VHF channels 16, 18, and 73. Submerged dredge pipe will lie on the lake floor, marked by orange round buoys every 500 feet. (2) white buoys will be seen North and South of the dredge. The white buoys indicate winch anchor locations. The disposal is in the East Cell of Cat Island. The primary contact will be the Superintendent Joseph Martin. His cell number is listed below. During rough seas, our pipe pontoon will be floating outside of the channel. It is bright yellow, 25'x8'x6' and has (2) flashing lights on each end that come on at night.

LNM: 35/24

LAKE MICHIGAN - Menominee River

From 22 Oct 2024 to 30 Nov 2024 Roen Salvage will be conducting soil drilling and sampling. Soil drilling and sampling will be occurring from a barge throughout the Menominee River, from the outer harbor entrance to the upstream limits of the federal channel. Stay clear of equipment and do not throw wakes

LNM: 42/24

LAKE SUPERIOR - Little Lake Harbor - Chart 14961

Shoaling has been reported in the entrance of Little Lake Harbor exceeding 5 feet above low water datum near the channel edges. Some cross sections of the channel are shoaled nearly the full width to 2 feet or more above low datum. The harbor should not be considered as a functional harbor or refuge. All mariners are requested to transit the area with caution.

LNM: 47/22

Lake Superior - Marquette MI

Shoaling has been reported at the south pier of the LS&I Iron Ore facility in Marquette MI. The actual water depth is currently significantly below the charted water depth. All mariners are requested to use caution when transiting the area.

LNM: 31/24

LAKE SUPERIOR - Grand Traverse Harbor Channel

There is significant shoaling in the Grand Traverse Harbor Channel between Grand Traverse Harbor LT 2(LLNR 151300) and Grand Traverse Harbor LT 3(LLNR15135). Depths around 2.5' spanning the width of the channel. All mariners are requested to transit the area with caution.

LNM: 37/24

SECTION VIII - LIGHT LIST CORRECTIONS

An Asterisk *, indicates the column in which a correction has been made to new information

(1)	(2)	(2)	(4)	(E)	(6)	(7)	(0)
(±)	(2)	(3)	(4)	(3)	(0)	(7)	(0)
No.	Name and Location	Position	Characteristic	Heiaht	Range	Structura	Domarko
INO.	Name and Location	1 0310011	Characteristic	Height	Range	Judetule	Kemaks

Page 15 of 16 Coast Guard District 9

SECTION VIII - LIGHT LIST CORRECTIONS (Continued)

(1)	(2)	(3)	(4)	(5)	(6)	(7)	(8)
No.	Name and Location	Position	Characteristic	Height	Range	Structure	Remarks
16645	GRAND PORTAGE PIER LIGHT	47-57-41.616N 089-41-01.860W	FI W 2.5s	12 4		On pile.	Maintained from Apr. 1 to 44/24 Nov. 1. Private Aid.

*

	ENCLOSURES		
	(1) LNM Section I - Special Notices		
1-Great I	Lakes Water Levels		
		LNM:	06/22
	(2) LNM Section II - Discrepancies		
N/A			
		LNM:	19/19
	(3) LNM Section III - Temporary Changes and Temporary Changes Corrected		
N/A	(,,)		
		LNM:	19/19
	(4) LNM Section IV - Chart Corrections		
N/A	(-) = =		
		LNM:	19/19
	(5) LNM Section V - Advance Notices		
N/A	(c) Entil Section V. Advance Notices		
		LNM:	19/19
	(6) LNM Section VI - Proposed Changes		
N/A	(b) ENIN Section VI - Proposed Changes		
,		LNM:	19/19
	(7) I NIM Continu VIII. Comprel		
1-Marine	(7) LNM Section VII - General Events		
	t Ninth District Bridge Maintenance/Activities		
3-Waterv	vay Analysis and Management System Survey	LNM:	19/19
		EM.1	10, 10
	(8) LNM Section VIII - Light List Corrections		
N/A		LNM:	10/10
		LINIM:	19/19

J. P. Hickey, RADM U. S. Coast Guard Commander, Ninth Coast Guard District

GREAT LAKES, CONNECTING CHANNELS AND ST. LAWRENCE RIVER WATER LEVELS AND DEPTHS

Expected water levels on the Great Lakes, Connecting Channels and the St. Lawrence River are given in inches above (+,0) or below (-,0) Low-Water Datum (LWD,0). LWD is a plane of reference on a navigation chart, also known as Chart Datum. LWD elevations shown below are given in International Great Lakes Datum, 1985 (IGLD 1985,0).

	Fam. 2004	Low Water	Exp	ected Levels (inch	nes above or belo	w Low Water Datı	ım,0)
	Forecast Point	Datum	Current	Week 1	Week 2	Week 3	Week 4
	Font	IGLD 1985	11-Oct	18-Oct	25-Oct	1-Nov	8-Nov
GREAT LAKES	·						
Lake Ontario		243.3	19	17	15	13	10
Lake Erie		569.2	33	31	31	29	28
Lake St. Clair		572.3	31	30	28	27	25
Lake Michigan-Huron		577.5	16	16	15	14	13
Lake Superior		601.1	6	5	5	5	4
ST. LAWRENCE RIVER							
Above Long Sault Dam	0	237.9	26	26	22	21	18
Above Iroquois Dam	1	240.3	16	15	12	11	7
Ogdensburg	2	242.4	18	17	13	11	8
Alexandria Bay	2.1	243.0	18	17	14	12	10
Head of river at Cape Vincent	3	243.3	19	17	15	13	10
DETROIT RIVER							
Lake Erie at Pelee Passage	4	569.2	33	31	31	29	28
Mouth of River at Gibraltar	5	569.5	33	32	31	30	28
Fort Wayne	5.1	571.1	35	33	32	31	29
Head of River above Belle Isle	6	572.0	32	31	29	28	26
ST. CLAIR RIVER							
Mouth of River at St. Clair Flats	7	572.3	31	30	28	27	25
Algonac	8	572.8	33	32	30	29	28
St. Clair	9	574.4	26	25	24	23	22
Blue Water Bridge	10	576.2	23	23	22	21	19
Head of River at Fort Gratiot	11	577.2	19	18	17	16	15
Lake Huron Approach Channel	12	577.5	16	16	15	14	13
ST. MARYS RIVER							
Mouth of River at Detour	13	577.5	16	16	15	14	13
West and Middle Neebish	14	577.8	14	13	13	12	11
Head of Little Rapids	15	578.4	13	12	11	10	9
U.S. Slip	16	578.7	12	11	10	9	8
Above Locks	17	600.4	8	8	7	7	6
Head of River at Point Iroquois	18	601.1	6	5	5	5	4

UNDERSTANDING THE FORECAST

Available water depth is determined for a location by adding (if+) or subtracting (if-) the amount from the above table to the appropriate channel depth shown in the profile Connecting Channel Depths Graphic or to water depths shown on National Oceanic and Atmospheric Administration (NOAA) navigational charts.

CAUTION

Depths so determined are representative of a still water surface elevation, disturbed by neither wind nor other causes. Depths, however, may be reduced or increased as much as several feet for short periods due to these disturbances, or when sections of channels develop shoals. Vessel masters should refer to "Local Notice to Mariners" for extent of shoaling and scattered bedrock projections in all channels. Ice conditions can have a dramatic impact on actual channel depth and can lead to large short-term water level fluctuations. Ice information can be found at the National Ice Center's website.

FOR FURTHER INFORMATION CONTACT:	FOR MORE INFORMATION VISIT:	WATER LEVEL INFORMATION SUPPLIED BY:
Detroit District Corps of Engineers	Detroit District Great Lakes Homepage	NOAA, National Ocean Service
477 Michigan Avenue	International Joint Commission	SSMC4, STATION 7523
Detroit MI, 48226	Great Lakes Information Network	1305 East-West Hwy
1-888-694-8318 ex. 1	NOAA Tides and Currents	Silver Spring, MD 20910-3233
email: hhpm@usace.army.mil	U.S. Coast Guard - District 9	(301) 713-2902



INTEROFFICE COMMUNICATION

10 October 2024

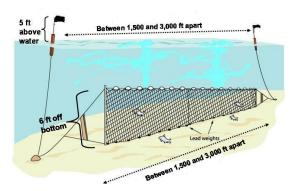
TO: Natural resource agency personnel and mariners operating on Lake Superior

FROM: Shawn P. Sitar, Fisheries Research Biologist, Marquette Fisheries Research

Station, Fisheries Division

SUBJECT: R/V Lake Char operations in Lake Superior 28 October- 08 November 2024

This is a note to inform you that we will be conducting a fall lake trout gill net survey aboard the Research Vessel *Lake Char* in Lake Superior starting 28 October and should finish by 08 November. We will be setting bottom set gill nets that are 1,200 ft long, extend about 6 feet from the bottom and are set overnight. Our fall sampling stations are generally less than 120 deep and within a few miles from shore. Our nets are marked with black and orange flagged staff buoys that are labeled with our agency identification.



We will be conducting our survey in the following areas of Lake Superior: Au Train Bay, Au Train Pt., Wood Island, Williams Island, Grand Island area, West Channel, and Pictured Rocks area.

Attached is the cruise schedule, map, and sampling station coordinates for the lake trout survey. Note that weather conditions may delay the sampling dates. Please provide copies of this cruise schedule to all pertinent personnel. Please note that we can be reached via MIDNR 800 MHz Radios on our primary radio channel on Zone B, FIMARQT, or via marine radio channel 16. Our radio call sign is *R/V Lake Char*. We can also be reached on the vessel via cell phone number 906-458-6925.

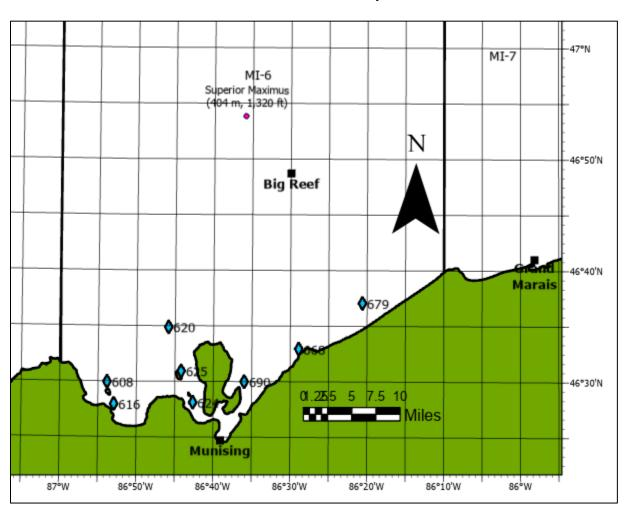
If you have any questions regarding our sampling schedule, please feel free to contact me by email at sitars@michigan.gov or by cell phone at (906)-235-1581. Thank you for your cooperation.

Attachment

2024 fall lake trout survey schedule for Marquette Fisheries Research Station (MFRS), Fisheries Division, Michigan Department of Natural Resources.

MIDNR-	MIDNR-R/V Lake Char 2024 Fall lake trout survey station positions.								
Dates	uľ	Column2	Station_no	site	latitude	longitude			
10/28	1	11/08/2024	616	Brownstone Reef	46 deg 28 min	86 deg 7 min			
10/28	-	11/08/2024	608	Au Train Island Reef	46 deg 30 min	86 deg 6 min			
10/28	-	11/08/2024	624	Williams Island Reef	46 deg 28 min	86 deg 17 min			
10/28	-	11/08/2024	620	Wood Island Shoal	46 deg 34 min	86 deg 14 min			
10/28	1	11/08/2024	625	Wood Island Reef	46 deg 31 min	86 deg 15 min			
10/29	-	11/08/2024	690	Trout Point Reef	46 deg 30 min	86 deg 24 min			
10/29	-	11/08/2024	668	Grand Portal Point	46 deg 32 min	86 deg 31 min			
10/29	-	11/08/2024	679	Beaver Hump	46 deg 37 min	86 deg 39 min			

Research Vessel Lake Char, MIDNR fall lake trout survey stations.





Marine Safety Information Bulletin

Commander Ninth Coast Guard District Prevention Division 1240 E. 9th Street Cleveland, OH 44199 MSIB Number: 003-24 Date: August 23, 2024 Contact: LCDR Jason Radcliffe

Phone: (206) 820-3336

Email: jason.a.radcliffe2@uscg.mil

Autonomous Unmanned Watercraft on the Great Lakes

The Ninth Coast Guard District is issuing this Marine Safety Information Bulletin to bring awareness to autonomous unmanned vessels operating on the Great Lakes.

The Great Lakes provides an ideal environment for unmanned autonomous vessels to conduct a myriad of scientific and research missions. Federal and State agencies, educational institutions, and technology developers are utilizing autonomous unmanned vessels to, for example, identify toxic algae blooms near drinking water intakes, monitor fish populations, and chart navigable channel depths.

While these vessels may provide useful service contributions, their increasing presence and diversity of form, shape, and function brings an added layer of complexity for other vessels navigating on the Great Lakes. Below are some suggested precautions that all mariners, vessel owners and operators should consider while planning an outing or transit.

Stay Informed: Research vessel deployment and operations are communicated to the U.S. Coast Guard and are advertised to the public via:



Broadcast Notice to Mariners (BNM) on VHF Channel 16.

BNM textual format:

https://www.navcen.uscg.gov/broadcast-notice-to-mariners

Ninth District *Local Notice to Mariners* (LNM): https://www.navcen.uscg.gov/local-notices-to-mariners-main

Subscribe to receive BNM's and/or LNM's weekly to your email: https://www.navcen.uscg.gov/subscribe-email-rss-feeds

<u>Maintain Navigational Awareness:</u> These vessels operate on the surface, underwater, or both and each vessel differs drastically in autonomy, anti-collision capability, and maneuverability. The safest approach is to regard these as hazards to navigation and once sighted- make all possible attempts to keep clear.

To aid mariners in sighting and avoidance, the common identifiers of autonomous unmanned watercraft(s) include the following vessel characteristics:

- A flashing white or yellow light
- Retro-reflective markings
- Markings that identify craft as UNMANNED
- Yellow or Orange paint scheme
- Radar reflector and/or Automatic Identification System (AIS)

If you have any questions concerning this matter, please contact Lieutenant Commander Jason Radcliffe at (206) 820-3336.

CURRENT NINTH DISTRICT BRIDGE MAINTENANCE/ACTIVITIES **Local Notice to Mariner Week [44/24]**

Items marked + have been entered in USAIMS

Note: Short-term bridge maintenance closures and various activities may only be published through Broadcast Notice to Mariners* and may not be included in the Local Notice to Mariners*. Mariners should both listen to Broadcast Notice to Mariners (BNM) and read Coast Guard Local Notice to Mariners (LNM) available by clicking HERE for the most recent and complete marine information.

- * Broadcast Notice to Mariners issued on VHF-FM Marine Channels 16 &22 [Subscribe Here]
- * Local Notice to Mariners [Subscribe Here]

To Subscribe to Bridge Maintenance & Activities Summary email click here.

There is a Microsoft Teams meeting with the US Coast Guard, Mariners, and Bridge Owners being held on the last Wednesday of every month at 1300 ET, and YOU are welcome to join in. Join on your computer or mobile app. Click here to join the meeting Or call in (audio only) +1 410-874-6742,,515305017# Phone Conference ID: 515 305 017#

*****NOTE****

Updating of the winter hours phone list has begun, we hope to publish it end-October.

PUBLIC NOTICES FOR 9th District BRIDGES: https://www.navcen.uscg.gov/D9BN

Please contact us with any questions or concerns:

Blair Stanifer (216) 902-6086 or William.B.Stanifer@uscg.mil (216) 902-6085 or Lee.D.Soule@uscg.mil Lee Soule Michael Walker

(216) 902-6087 or Michael.O. Walker2@uscg.mil

FAX: (216) 902-6088

Commander (dpb) Ninth Coast Guard District 1240 E. 9th St. Room 2047B Cleveland, Ohio 44199-2001

FEDERAL REGULATIONS DOCKET STATUS

Regulations.gov enter the USCG - docket number in the search window to review all comments and documents associated with the project.

USCG-2023-0185 - FR – Sandusky Bay – Under Legal review USCG-2024-0407 - TD - Manitowoc, WI – Under Legal Review

GREAT LAKES REGION

GREAT LAKES, Drawbridge Delay Reports, Chart 14500

Mariners are requested to submit Reports of Drawbridge Signal/Operations Delays directly to the Ninth Coast

Guard District Bridge Branch using the attached form. Reports of signal or drawbridge delays have been processed by Coast Guard Marine Safety Offices in recent years but will now be processed and traced by the Bridge Branch. Reports may be sent by mail, e-mail, or by fax. The mailing address and fax number are on the form.

[08/05] [34/12]

GREAT LAKES, Drawbridge Civil Monetary Penalty Adjustments for Inflation, Chart 14500

DHS adjusts for inflation its civil monetary penalties for 2024, in accordance with the Federal Civil Penalties Inflation Adjustment Act Improvements Act of 2015 and Executive Office of the President (EOP) Office of Management and Budget (OMB) guidance. DHS is also accounting for additional civil monetary penalties that the U.S. Coast Guard is statutorily authorized to collect. The new penalty amounts will be effective for penalties assessed after June 28, 2024 whose associated violations occurred after November 2, 2015.

The Coast Guard is authorized to assess nearly 150 penalties involving maritime safety and security and environmental stewardship that are critical to the continued success of Coast Guard missions. Various statutes in titles 14, 16, 19, 33, 42, 46, and 49 of the U.S.C. authorize these penalties. Titles 33 and 46 authorize the vast majority of these penalties as these statutes deal with navigation, navigable waters, and shipping. For a more detailed discussion of the civil monetary penalties assessed by the Coast Guard, see the 2016 IFR preamble at 81 FR 42992. To view the full document, visit 89 FR 53849. **Bridges: New penalty is \$35,516.00 (for each violation, per day, and/or per vessel).**

ST. LAWRENCE SEAWAY

NY STATE CANAL SYSTEM

(Everything West of St. Johnsville, NY)

NY - NEW YORK STATE CANAL SYSTEM - Erie Canal - Chart 14786

From March 15, 2024, through **January 31, 2025**, daily, contractors will utilize scaffolding and man lifts above low steel of the E144C I-390 Bridge at mile 258.65 and the E144D I-390 Bridge at mile 258.68 over the Erie Canal.

[42/23] +

NY - NEW YORK STATE CANAL SYSTEM - Erie Canal - Chart 14786

From June 10, through **November 8, 2024**, between the hours of 0600 and 2100, daily, a 30-foot Harcon will be inspecting all bridges from E101 Leach Road Bridge at Mile 221.01 to E211 County Road 5 Bridge at Mile 304.13 over the Erie Canal. The Harcon will monitor VHF-FM marine Channel 16 and will move to accommodate vessels if a 30-minute advance notice is provided.

[17/24] +

NY - NEW YORK STATE CANAL SYSTEM - Erie Canal - Chart 14786

From July 8, 2024, through **November 30, 2024**, scaffolding will be installed under the E-234 Transit Road Bridge at Mile 320.97 over the Erie Canal that hangs approximately 3-feet below low steel. [24/24] +

NY - NEW YORK STATE CANAL SYSTEM - Erie Canal - Chart 14786

From March 1, 2025, through **June 30, 2025**, scaffolding will be installed under the E-234 Transit Road Bridge at Mile 320.97 over the Erie Canal that hangs approximately 3-feet below low steel. [24/24] +

LAKE ERIE - MAHONING RIVER - NIAGARA RIVER- ALLEGHENY RIVER

NY - LAKE ERIE – Buffalo Harbor – Chart 14833

From January 1 through **March 31, 2025**, the Canadian National International Railroad Bridge at mile 3.8 over the Black Rock Canal will be secured to masted navigation for maintenance. Vessels able to pass under the bridge without an opening may do so at any time.

[30/23] +

NY - LAKE ERIE - Niagara River - Chart 14833

From August 28, 2023, through **July 26, 2026**, scaffolding that extends approximately 3-feet below low steel will be installed under the South Grand Island Bridge at Mile 3.40 and the North Grand Island Bridge at Mile 18, both over the Niagara River. A 16-foot by 32-foot materials barge and a 4-foot by 40-foot temporary dock will be used under the bridges.

[32/23] +

OH - LAKE ERIE - Toledo Harbor - Chart 14847

From July 17, 2024, through **March 31, 2025**, a 60-foot by 60-foot barge will be working at the Martin Luther King Jr. Memorial Bridge at Mile 4.30 over the Maumee River. The barge will move to accommodate larger vessels if provided a 3-hour advance notice directly to the barge on VHF-FM Marine Channel 16. Additionally, from December 1, 2024, through March 31, 2025, scaffolding/containment will be installed that hangs approximately 3-feet below low steel of the bridge bascule spans; however, the scaffolding will allow the bridge to operate normally.

[29/24] +

*****REVISED****

OH - LAKE ERIE - Toledo Harbor - Chart 14847

From August 14 through **November 30, 2024**, between the hours of 0700 and 1600, Monday through Friday a 30-foot by 90-foot barge will be working at the Martin Luther King Jr. Memorial Bridge at Mile 4.30 over the Maumee River. The barge will monitor VHF-FM Marine Channel 16 and passing arrangements can be made directly with the Great Lakes Concrete Restoration Barge. [33/24] [34/24] +

OH - LAKE ERIE - Cleveland Harbor - Chart 14839

From January 20 through **March 15, 2025**, the Eagle Avenue Bridge at Mile 2.80 over the Cuyahoga River will be secured to masted navigation and a 180-foot by 52-foot barge will be positioned under the drawspan to facilitate the removal of the bridge. Vessels able to pass under the bridge without an opening and around the barge may do so at any time.

[36/24] +

DETROIT RIVER - LAKE ST. CLAIR - ST. CLAIR RIVER - RIVER ROUGE

*****REVISED****

MI - DETROIT RIVER - Main Channel - Chart 14848

From November 1, 2022, through **December 1, 2024**, contractors will be constructing the Gordie Howe International Bridge at mile 16.7 over the Detroit River. No equipment will be placed in the water. Overhead work will have temporary steady burning yellow lights to mark new construction. A moving platform with quick flashing red lights and orange or red ball fenders on the bottom four corners with a safety net that hangs approximately 15-feet below low steel will be constructing the bridge. Mariners should avoid passing directly under the platform at any time. Snooper type vehicles will be utilized on the bridge throughout construction. Spotters will warn of approaching vessels and move the man lift to allow vessels to pass. When construction is

completed and all equipment removed, the final vertical clearances for the bridge will be 152-feet for the center 100-feet of the navigation channel. No less than 137-feet of vertical clearance will be available at the channel limits. Vertical clearances are based on IGLD85.

[47/20] [07/22] [02/24] [30/24] +

NOTE: Over the water construction is basically complete and extensions to construction have been issued to accommodate demobilization of equipment.

MI – SAINT CLAIR RIVER – Chart 14852

From June 14, 2024, through **December 20, 2025**, scaffolding that hangs approximately 4-feet below low steel will be installed under the Blue Water Bridge at Mile 39.1 over the St. Clair River. Steady burning yellow lights will warn mariners of the temporary reduction in clearances.

[22/24] +

MI - DETROIT RIVER - River Rouge - Chart 14854

From December 2 through **December 10, 2024**, between the hours of 0700 and 1700, Monday through Saturday, the Fort Street Bridge at Mile 2.20 over the River Rouge will require a 2-hour advance notice for openings. Mariners should provide advance notice directly to the drawtender.

[43/24] +

LAKE HURON

*****REVISED****

MI - LAKE HURON - Saginaw River - Chart 14867

From April 19, through **November 30, 2024**, the Independence Street Bridge at Mile 3.88, over the Saginaw River will have two barges 80-foot by 40-foot or smaller working under the bridge. If needed the barges will move with a 2-hour advance notice. Mariners should provide advance notice for the barges by calling 608-425-0171.

[17/23] [47/23] [17/24] +

MI - LAKE HURON - Saginaw River - Chart 14867

From December 1, 2024, through **March 31, 2025**, the Independence Bridge, mile 3.88, over the Saginaw River will be secured to masted navigation. Vessels able to pass under the bridge without an opening may do so at any time. Two 80x40-foot barges will be working under the bridge, and they will move if a 2-hour advance notice is provided by calling 608-425-0171. During the winter the ice will be degraded due to the movement of barges and the ice under the bridge should be considered unsafe for pedestrians or vehicles. [21/24] +

*****REVISED****

MI - LAKE HURON - Saginaw River - Chart 14867

From December 1, 2024, through March 31, 2025, the Lafayette Street Bridge at Mile 6.78, over the Saginaw River will be secured to masted navigation. Vessels able to pass under the bridge without an opening may do so at any time. Additionally, starting on October 1, 2024, six barges 80x100-foot or smaller, will be working under the bridge, and they will move if a 2-hour advance notice is provided by calling 608-425-0171. From December 15, 2024, through November 30, 2025, a cofferdam will be installed that measures approximately 60-feet by 95-feet, that reduces the navigation channel by 2-feet on either side leaving approximately 146-foot channel available for vessels. The red pier lights will be moved to the cofferdam sides to show the temporary reduction in horizontal clearance. From November 4, 2024, through November 15, 2028, trestles will be installed extending outward from shore approximately 50-feet. Flashing yellow lights will warn mariners of the trestle's location. From During the winter, the ice will be degraded due to the movement of barges and the ice under the

bridge should be considered unsafe for pedestrians or vehicles. [30/24] [44/24] +

SAINT MARY'S RIVER

LAKE MICHIGAN - EAST

MI - LAKE MICHIGAN - St Joseph River - Chart 14930

From December 16, 2024, Through **April 7, 2025**, and again from December 16, 2025, Through April 7, 2026, the Twin Cities Bicentennial Bridge at Mile 1.30, over the St. Joseph River, will be secured to masted navigation for maintenance. Vessels able to pass under the bridge without an opening may do so at any time. [32/24] +

MI - LAKE MICHIGAN - St Joseph River - Chart 14930

On **November 5, 2024**, between the hours of 0900 and 1500 the CSX Railroad Bridge at Mile 0.67 over the St. Joseph River will be secured to masted navigation for maintenance. Vessels able to pass under the bridge without an opening may do so at any time.

[43/24] +

LAKE MICHIGAN - MICHIGAN CITY & INDIANA HARBOR & GARY HARBOR

*****REVISED****

IN - LAKE MICHIGAN – Indiana Harbor Canal – Chart 14927

From 2359 Friday to 2359 on Sunday on the following weekends in **2025**, the Elgin, Joliet, and Eastern Railroad Bridge at Mile 0.68 over Indiana Harbor Canal will be secured to masted navigation for maintenance. Vessels able to pass under the bridge without an opening may do so at any time. March 15-16, March 22-23, March 29-30, April 5-6, and **April 19-20**. [39/24] +

LAKE MICHIGAN – CALUMET RIVER & LITTLE CALUMET RIVER

IL - LAKE MICHIGAN - Calumet Harbor - Chart 14927

The Coast Guard has received a report that the lights on the Norfolk Southern Railroad Bridge at Mile 12.49 over the Little Calumet River are extinguished.

[27/24] +

IL - LAKE MICHIGAN - Calumet Harbor - Chart 14927

The Coast Guard has received a report that the center lights on the Norfolk Southern Railroad Bridge at Mile 5.59 over the Calumet River are extinguished.

[27/24] +

IL - LAKE MICHIGAN - Calumet Harbor - Chart 14927

From 2359 on January 31, 2026, through 2359 on February 7, 2026, and again from 2359 on February 21, 2026, to 2359 on February 28, 2026, the 92nd Street Bridge at mile 0.76 (CORPS MILE 332.4) and the 100th Street Bridge at mile 1.78 (CORPS MILE 331.4) over the Calumet River will be secured to masted navigation. Vessels able to pass under the bridge without an opening may do so at any time.

From 2359 on January 31, 2027, to 2359 on February 6, 2027, and again from 2359 on February 21, 2027, to 2359 on February 27, 2027, the 95th Street Bridge at mile 1.09 (CORPS MILE 332.1) and the 106th Street Bridge at mile 1.78 (CORPS MILE 330.6) over the Calumet River will be secured to masted navigation. Vessels able to pass under the bridge without an opening may do so at any time.

The use of barges under the bridge(s) is authorized but the barge(s) must monitor VHF-FM Marine Channel 16 and move to accommodate vessels with a 3-hour advance notices. Mariners should provide advance notice directly to the barge. Barge characteristics will be provided closer to the event.

[43/24] +

IL - LAKE MICHIGAN - Calumet Harbor - Chart 14927

On **October 29, 2024**, between the hours of 0800 and 1700, divers will be inspecting the 106th Street Bridge at mile 2.58 (CORPS MILE 330.6) over the calumet River. A 20-foot dive boat will monitor VHF-FM Marine Channel 16 and spotters will move the divers to allow vessels to pass.

[43/24] +

<u>CHICAGO RIVER – MAIN RIVER CHANNEL, NORTH BRANCH, NORTH SHORE CHANNEL, AND SOUTH BRANCH AND SOUTH FORK OF SOUTH BRANCH</u>

IL - LAKE MICHIGAN - Chicago Harbor - Chart 14927

From 0600 on January 20 through 0600 on **January 27, 2025**, the Amtrak Bridge at Mile 3.77 (CORPS MILE 323.5) over the South Branch of the Chicago River will be secured to masted navigation. Vessels able to pass under the bridge without an opening may do so at any time.

[39/24] +

IL - LAKE MICHIGAN - Chicago Harbor - Chart 14927

From October 14 through **December 6, 2024**, between the hours of 0700 and 1600, Monday through Friday, a 50-foot by 25-foot barge will be working under the Grand Avenue Bridge at Mile 2.00 (CORPS MILE 325.9) over the North Branch of the Chicago River. The barge will monitor VHF-FM Marine Channel 16 and will move with a 1-hour advance notice. [40/24] +

CALUMET SAG CHANNEL

*****REVISED****

IL - LAKE MICHIGAN - Calumet-SAG Channel - Chart 14927

From February 20, 2024, through **November 1, 2025**, scaffolding that hangs approximately 6-feet below low steel will be installed under one half of the 127th Street Bridge at Mile 18.81 (CORPS MILE 314.2) over the Calumet-SAG Channel. A 40-foot by 50-foot barge will be used at the bridge and will move if provided a 30-minute advance notice of arrival on VHF-FM marine Channel 16. [03/24] [04/24] [10/24] +

CHICAGO SANITARY AND SHIP CANAL, KANKAKEE RIVER & ROCK RIVER

(Lake Michigan to Mile 36.2/291.1)

*****REVISED****

IL - LAKE MICHIGAN - Chicago Sanitary and Ship Canal - Chart 14927

From September 13, through August 31, 2025, scaffolding will be installed that hangs approximately 3-feet below low steel of the South-Central Avenue Bridge at mile 11.1 (CORPS MILE 316.2) over the Chicago Sanitary and Ship Canal.

[03/24][23/24][38/24] +

IL - LAKE MICHIGAN - Chicago Sanitary and Ship Canal - Chart 14927

From November 18 **through November 22, 2024**, between the hours of 0700 and 1800 each day inspectors will utilize snooper trucks under the 9th Street Bridge at Mile 34.6 (CORPS MILE 292.7) over the Chicago Sanitary and Ship Canal. Spotters will warn of approaching vessels and move the manlift to allow vessels to pass. [41/24] +

IL - LAKE MICHIGAN - Chicago Sanitary and Ship Canal - Chart 14927

On November 8 and **November 9, 2024**, between the hours of 2200 and 0700 each day, inspectors will utilize snooper trucks under the South Harlem Avenue (I-171) Bridge at Mile 13.3 (CORPS MILE 314.0) over the Chicago Sanitary and Ship Canal. Spotters will warn of approaching vessels and move the man lift to allow vessels to pass. [44/24] +

LAKE MICHIGAN – WEST

*****REVISED****

WI - LAKE MICHIGAN - Milwaukee Harbor - Chart 14924

From March 25 through **November 27, 2024**, between the hours of 0700 and 1700, Monday through Friday, two barges 70-feet by 50-feet or smaller will be painting the Holton Street Bridge, mile 2.84, over the Milwaukee River. Containment will hang from low steel of the bridge to the barge deck. The barges will move to accommodate vessels if a 2-hour advance notice is provided by calling 262-366-5121. [11/24] [31/24] +

*****REVISED****

WI - LAKE MICHIGAN - Milwaukee Harbor - Chart 14924

From July 22, 2024, through **October 31, 2024**, one bridge leaf of the Cherry Street Bridge at Mile 2.29 over the Milwaukee River will be secured to masted navigation while the other bridge leaf operates normally for the passage of vessels. From November 1, 2024, through April 1, 2025, both leaves will be secured to masted navigation. Vessels able to pass under the bridge without an opening may do so at any time. Between the hours of 0600 and 1700, Monday through Saturday, three barges, 60-foot by 80-foot or smaller will be working at the bridge, the barges will monitor VHF-FM Marine Channel 16 and move if a 3-hour advance notice is provided. Mariners may also provide advance notice by radio or by calling 312-735-1639. [24/24] [29/24] +

WI - LAKE MICHIGAN - Milwaukee Harbor - Chart 14924

The Coast Guard is temporarily modifying the operating schedule that governs the Cherry Street Bridge, mile 2.29, over the Milwaukee River. The Wisconsin Department of Transportation and the City of Milwaukee have requested this temporary deviation to allow contractors to complete an extensive rehabilitation of the bridge. This temporary final rule is effective from September 26, 2024, through 11:59 p.m. on **April 1, 2025**. To view documents mentioned in this preamble as being available in the docket, go to https://www.regulations.gov. Type the docket number USCG-2024-0018 in the "SEARCH" box and click "SEARCH". In the Document Type column, select "Supporting & Related Material." [40/24] +

WI - LAKE MICHIGAN - Racine Harbor - Chart 14904 - US4W133M

On **November 9, 2024**, between the hours of 1700 and 2000, State Street Bridge at mile 0.31 over the Root River will be secured to masted navigation in conjunction with the City of Racine Holiday Parade. Vessels able to pass under the bridge without an opening may do so at any time. [43/24] +

LAKE MICHIGAN – Sturgeon Bay Ship Canal – Green Bay – Fox River – Wolf River

WI - LAKE MICHIGAN - Green Bay - Chart 14918

From December 1, 2026, through March 31, 2027, the Tilleman Memorial Bridge at mile 2.27 over the Fox River will be secured to masted navigation. Vessels able to pass under the bridge without an opening may do so at any time.

[49/23] +

*****REVISED****

WI - LAKE MICHIGAN - Fox River - Chart 14916

from October 8, 2026, through **April 8, 2027**, the Wisconsin Street Bridge at mile 56.72 over the Fox River will be secured to masted navigation and scaffolding that hangs approximately 4-feet will be installed under the bridge. Vessels able to pass under the bridge safely, without an opening may do so at any time. [02/24] [03/24] +

WI - LAKE MICHIGAN - Sturgeon Bay Ship Canal - Chart 14919

From October 14 through **October 31, 2024**, between the hours of 0700 and 1600, Monday through Thursday, the Michigan Street Bridge at Mile 4.3 over the Sturgeon Bay Ship Canal will be secured to masted navigation due to maintenance. Vessels able to pass under the bridge without an opening may do so at any time. There will be an opening at noon each day for vessels waiting at the bridge.

[32/24] +

*****REVISED****

WI - LAKE MICHIGAN - Fox River - Chart 14916

From October 3 through **November 15, 2024**, between the hours of 0730 to 1900, Monday through Friday two 60-foot by 30-foot or smaller barges will be working at the proposed South Bridge Connector Bridge at mile 9.94 over the Fox River. The barges will monitor VHF-FM Marine Channel 16 and make passing arrangements with other vessels. +

[40/24] [41/24]

WI - LAKE MICHIGAN - Fox River - Chart 14916

From January 27 **through February 21, 2025**, the Ray Nitschke Bridge at mile 1.58, over the Fox River will be secured to masted navigation for maintenance. Vessels able to pass under the bridge without an opening may do so at any time.

[41/24] +

LAKE SUPERIOR

WI - LAKE SUPERIOR - Duluth-Superior Harbor - Chart 14975

From October 3 through **November 11, 2024**, scaffolding will be installed that hangs approximately 10-feet below low steel of the Bong Bridge at Mile 5.20 over the St. Louis Bay and River. Two 40-foot by 60-foot barges will be making repairs to the bridge piers, these barges will move as needed and can be contacted on VHF-FM Marine Channel 16.

[36/24] +

RAINY LAKE, RAINY RIVER, LAKE OF THE WOODS, WISCONSIN RIVER, MISSISSIPPI RIVER, & RED RIVER OF THE NORTH

(Revised 04/23) NINTH DISTRICT DRAWBRIDGE SIGNALS OR OPERATIONAL DELAYS FORM

Ninth Coast Guard District	NOTE: Reports of Delay will be processed only when all items	
1240 E. 9 th Street – Room 2047b	are fully addressed and reports submitted within 15	
Cleveland, Ohio 44199-2060	days of reported delay / difficulty. Attach additional	
Phone: (216) 902-6087	sheets if necessary.	
, ,	Lee.D.Soule@uscg.mil, and Michael.O.Walker2@uscg.mil	
CONFIDENTIALITY, Places should be seen if you		
·	•	
9. HOW DID YOU SIGNAL?		
(Check all that apply)		
10. WHEN DID THE BRIDGE REPLY?	11. WHAT DID THE DRAWTENDER SAY?	
SAID, AND WHAT THE BRIDGE SAID?		
13. WHAT TIME DID THE BRIDGE OPEN?	14. WHAT TIME DID YOU START THROUGH?	
(18 111)		
17. DESCRIBE ANY WEATHER OR WATER O	CONDITIONS THAT AFFECTED MANUEVERABILITY WHILE YOU WAITED?	
18. DESCRIBE WHETHER ANY PEDESTRIAN	IS, VEHICLES, OR TRAINS WERE STOPPED ON THE BRIDGE OR CROSSING THE BRIDGE?	
_		
19. PROVIDE ANY ADDITIONAL INFORMAT	land, Dhio 4419-2060 days of reported delay / difficulty. Attach additional sheets if necessary.	
20. YOUR NAME, E-MAIL, PHONE NUMBER	R, AND ADDRESS:	
2. DID YOU COMMUNICATE WITH THE BRIDGE AFTER YOUR ARRIVAL? PLEASE PROVIDE DETAILS INCLUDING TIMES, WHAT YOU AID, AND WHAT THE BRIDGE SAID? 3. WHAT TIME DID THE BRIDGE OPEN? 14. WHAT TIME DID YOU START THROUGH? 5. WHAT TIME DID YOU CLEAR? 16. WHAT ACTIONS DID YOU TAKE WHILE YOU WAITED FOR THE BRIDGE TO OPEN (e.g. tie up, hold position, use thrusters, return to dock)? 7. DESCRIBE ANY WEATHER OR WATER CONDITIONS THAT AFFECTED MANUEVERABILITY WHILE YOU WAITED? 8. DESCRIBE WHETHER ANY PEDESTRIANS, VEHICLES, OR TRAINS WERE STOPPED ON THE BRIDGE OR CROSSING THE BRIDGE? ROVIDE AS MUCH DETAIL AS POSSIBLE. 9. PROVIDE ANY ADDITIONAL INFORMATION YOU THINK WOULD BE HELPFUL? 0. YOUR NAME, E-MAIL, PHONE NUMBER, AND ADDRESS:		

(Revised 04/23) NINTH DISTRICT DRAWBRIDGE SIG	NALS OR OPERATIONAL DELAYS FORM – ADDITIONAL INFORMATIION PAGE
TO: Commander (dpb) Ninth Coast Guard District 1240 E. 9 th Street – Room 2047b Cleveland, Ohio 44199-2060 Phone: (216) 902-6087 Fax: (216) 902-6088 E-Mail: William.B.Stanifer@uscg.mil, Lee.D.So	DATE:
PLEASE USE THIS FORM TO PROVIDE ANY ADDITION	NAL INFORMATION?
	Coast Guard District NOTE: Reports of Delay will be processed only when all items are fully addressed and reports submitted within 15 and, Ohio 44199-2060 and, Ohio 44199-2060 c: (216) 902-6087 NOTE: Reports of Delay will be processed only when all items are fully addressed and reports submitted within 15 days of reported delay / difficulty. Attach additional sheets if necessary.
VOUR MANE E MAN BUONEMUNTER AND THE	
YOUR NAME, E-MAIL, PHONE NUMBER, AND ADDRI	£55:



CHANNEL OBSTRUCTION REPORT U.S. Army Corps of Engineers – Buffalo District

PROJECT NAME: Cuyahoga River
DATE OBSERVED: 12/07/2023

CREW: D. Banning, D. Bognar

OBJECT: Multiple unknown

LATTITUDE: 41° 29' 23.1785" N

LONGITUDE: 81° 41' 54.1661" W

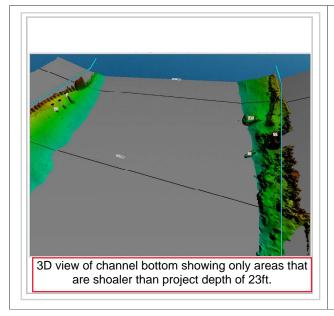
SURVEY DATA

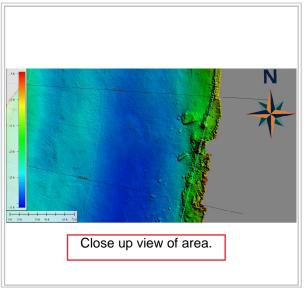


Multiple objects along easterly edge of Federal Channel between Sta. 211+00 & 213+00. Object Depths shown in red. Federal Channel shown in cyan.

View: NE down channel line

Hypack Channel View





Waterway Analysis and Management System Survey Name of Waterway: User Information Commercial User Recreational User Number of years in the maritime industry or number of years using this waterway: Number of transits in the waterway per year: _____ Number of night transits of waterway: _____ Start: _____End:____ Seasonal Dates: Name of Vessel: Net Tons: Bridge Height of Eye: Cargo Carried: Navigational tools used: (ECDIS/ECPINS, GPS, DGPS, VISUAL, RADAR)_____ What area do you believe is the most dangerous or difficult to navigate:_____ Are the floating aids to navigation (lighted and unlighted buoys) adequate for this waterway:

Are the fixed aids to navigation (lights, ranges, lighthouses, daybeac adequate for this waterway:	
Are the year round and lighted ice buoys adequate:	
Are there buoys that you feel should be changed to fixed aids to nav	igation?
Are there any buoys that could be eliminated from this waterway:	
Are there any buoys with sound signals that the bell or gong could b removed:	e
Are there any areas that require additional aids to navigation in this waterway:	
Do the nautical charts, Coast Pilot, and Light List meet your needs for waterway:	or this

	orivate Aids to Navigation that you find misleading or interformers system in the waterway:	ere
any additi	on comments on this waterway:	

Thank you for taking time to comment on this waterway. Your input as a mariner very valuable to the U. S. Coast Guard in evaluating waterways to make them safe and as easily navigable as possible. Please feel free to contact D09-DG-District-D9-ATON-Support@uscg.mil with any other questions or concerns about any aids to navigation in the Great Lakes. The survey can be mailed to:

Commander (dpw-2) Ninth Coast Guard District 1240 East Ninth Street Cleveland, Ohio 44199