

U.S. Department of Homeland Security

United States Coast Guard

LOCAL NOTICE TO MARINERS

District: 9 Week: 36/24

Issued by: Commander (dpw) Ninth Coast Guard District 1240 East Ninth Street, Cleveland, OH 44199-2060 Telephone: (571) 608-1683

Direct questions about this LNM to the above address.

All distances in this publication are STATUTE MILES unless otherwise noted.*

District Nine Internet Address https://www.atlanticarea.uscg.mil/Our-Organization/District-9/
District Nine Local Notice to Mariners email Address D09-DG-District-D9-LocalNoticetoMariners@uscg.mil

** Navigation Information Service watchstander, 24 hours a day at (703) 313-5900 ** **Internet Address** https://www.navcen.uscg.gov/

Light List Reference: Commandant Publication P16502.7, VOL VII, 2023 Edition

Coast Pilot Reference: 2024 U.S. Coast Pilot 6 Great Lakes 54th Edition

Coast Pilot Reference: 2024 U.S. Coast Pilot 6 Great Lakes 54th Edition
Coast Pilots, along with corrections are available at: https://nauticalcharts.noaa.gov/publications/coast-pilot/index.html
The Local Notice to Mariners is available on the Internet at https://www.navcen.uscg.gov/local-notices-to-mariners-by-cg-district You will also have links to other government agencies- web pages including the US Army Corps of Engineers and the National Ocean Service.

REPORT DISCREPANCIES IN AIDS TO NAVIGATION TO THE NEAREST COAST GUARD UNIT

The Ninth District and all Sector offices for their areas of responsibility issue a BROADCAST NOTICE TO MARINERS.

The following Broadcast Notice to Mariners have been incorporated into this week's Local Notice to Mariners:9

Sector Eastern Great Lakes - EGL181-24 through EGL185-24

Ninth District - C107-24 through C115-24

Sector Detroit, MI - D113-24 through D119-24

Sector Lake Michigan, WI - M312-24 through M319-24

Sector Northern Great Lakes- NGL088-24 through NGL090-24

The United States Coast Guard Navigation Information Service (NIS), operated by the USCG Navigation Center, is staffed 24 hours a day, 7 days a week. The NIS provides information on the current operational status, effective policies, and general information for GPS and DGPS. The NIS also disseminates Safety Broadcasts (BNM), Local Notice to Mariners (LNM), and the latest Notice Advisory to Navstar Users (NANU). NANU notices can be obtained via email subscription through the USCG Navigation Center website: https://cgls.uscg.mil/mailman/listinfo/nanu. In addition, the NIS investigates all reports of degradation or loss of GPS, DGPS or AIS service. Users are encouraged to report all degradation or loss of radio navigation services to the NIS via any of the following: Phone: (703) 313-5900, mail to: webmaster@smtp.navcen.uscg.mil, or on the internet at: https://www.navcen.uscg.gov

ABBREVIATIONS

A through H

ADRIFT - Buoy Adrift
AICW - Atlantic Intracoastal Waterway
AI - Alternating
B - Buoy
BKW - Breakwater
bI - Blast
BNM - Broadcast Notice to Mariner

bu - Blue C - Canadian CHAN - Channel

CGD - Coast Guard District

C/O - Cut Off
CONT - Contour
CRK - Creek
CONST - Construction
DAYMK/Daymk - Daymark
DBN/Dbn - Daybeacon
DBD/DAYBD - Dayboard
DEFAC - Defaced
DEST - Destroyed

I through O I - Interrupted

ICW - Intracoastal Waterway IMCH - Improper Characteristic INL - Inlet INOP - Not Operating INT - Intensity ISL - Islet Iso - Isophase kHz - Kilohertz LAT - Latitude LB - Lighted Buoy LBB - Lighted Bell Buoy LBB - Lighted Horn Buoy LGB - Lighted Gong Buoy LONG - Longitude LNM - Local Notice to Mariners LT - Light CONT - Light Continuous LTR - Letter

LWB - Lighted Whistle Buoy

P through Z

PRIV - Private Aid
Q - Quick
R - Red
RACON - Radar Transponder Beacon
Ra ref - Radar reflector
RBN - Radio Beacon
REBUILT - Aid Rebuilt
RECOVERED - Aid Recovered
RED - Red Buoy
REFL - Reflective
RRL - Range Rear Light
RELIGHTED - Aid Relit
RELOC - Relocated
RESET ON STATION - Aid Reset on Station
RFL - Range Front Light
RIV - River
RRASS - Remote Radio Activated Sound Signal
s - seconds

DISCON - Discontinued DMGD/DAMGD - Damaged

ec - eclipse EST - Established Aid

ev - every EVAL - Evaluation EXT - Extinguished

F - Fixed fl - flash Fl - Flashing G - Green

GIWW - Gulf Intracoastal Waterway

HAZ - Hazard to Navigation

HBR - Harbor

HOR - Horizontal Clearance

HT - Height

LWP - Left Watching Properly

MHz - Megahertz MISS/MSNG - Missing Mo - Morse Code

MRASS - Marine Radio Activated Sound Signal

MSLD - Misleading N/C - Not Charted

NGA - National Geospatial-Intelligence Agency

NO/NUM - Number NOS - National Ocean Service

NW - Notice Writer OBSCU - Obscured

OBST - Obstruction OBSTR - Obstruction Oc - Occulting

ODAS - Anchored Oceanographic Data Buoy

si - silent SIG - Signal SND - Sound

SPM - Single Point Mooring Buoy

SS - Sound Signal STA - Station STRUCT - Structure St M - Statute Mile

TEMP - Temporary Aid Change

TMK - Topmark

TRLB - Temporarily Replaced by Lighted Buoy TRLT - Temporarily Replaced by Light TRUB - Temporarily Replaced by Unlighted Buoy

USACE - Army Corps of Engineers

W - White Y - Yellow

Additional Abbreviations Specific to this LNM Edition:

LIB - Lighted Ice Buoy

SECTION I - SPECIAL NOTICES

This section contains information of special concern to the Mariner.

Cancellation of NOAA Paper and Raster Nautical Charts

The National Oceanic and Atmospheric Administration (NOAA) is undertaking a multi-year program to end production and maintenance of its suite of over 1,000 traditional paper nautical charts and all associated raster chart products and services, including: Print-on-Demand (POD) paper nautical charts, Full-size chart PDF files, BookletChart™ PDF files, NOAA raster navigational charts (NOAA RNC®), the NOAA RNC tile service, and the online RNC viewer.

Six months notice of the intent to cancel a specific chart is provided in a "Last Edition" notice. The final cancellation of a chart is made in a "Canceled" notice. Both types of notices will appear in LNM Section IV, "Chart Correction." A comprehensive list of all canceled NOAA charts is available at: http://www.charts.noaa.gov/MCD/Dole.shtml.

Traditional paper nautical chart production is ending to enable the creation and maintenance of larger scale, more up-to-date, higher quality coverage of NOAA's electronic navigational chart (NOAA ENC®) product. This will significantly enhance the amount of charted detail available to mariners. More information about NOAA's program to sunset traditional paper charts is on the NOAA Coast Survey website at: https://nauticalcharts.noaa.gov/charts/farewell-to-traditional-nautical-charts.html

An online NOAA Custom Chart application at: https://devgis.charttools.noaa.gov/pod is available to create chart images from ENC data, which may then be printed. Notices to Mariners will not be issued for NOAA Custom Charts.

LNM: 04/20

SAFETY NOTICE - NAVIGATIONAL RANGE AND SECTOR LIGHTS ON ELECTRONIC CHARTS

The U.S. Coast Guard has become aware that the Range and Sector Light Characteristic labels are not displayed on Electronic Navigational Charts (ENCs) when used in an Electronic Chart Display and Information System (ECDIS) due to limitations of the S-52 ECDIS display specification. Mariners may query the ENC data directly within ECDIS or refer to the Light List for complete information on Range and Sector Light Characteristics.

LNM: 39/22

PUBLICATION OF NVIC 03-23 GUIDANCE ON NAVIGATIONAL SAFETY IN AND AROUND OFFSHORE RENEWABLE ENERGY INSTALLATIONS (OREI)

The Coast Guard has published Navigation and Vessel Inspection Circular (NVIC) 03-23: Guidance on Navigational Safety In and Around Offshore Renewable Energy Installations (OREI) to highlight considerations when planning and undertaking voyages in the vicinity of offshore renewable energy installations (OREI) in U.S. waters. The prudent mariner should review and utilize this NVIC to make an informed risk assessment prior to navigating within or in the vicinity of an OREI. Important Maritime Safety Information (MSI) relating to OREIs is distributed by Local or Broadcast Notices to Mariners (LNM or BNM) promulgated by Coast Guard Districts. Marine Safety Information Bulletins (MSIB) released by the local Captain of the Port (COTP) may be issued to provide supplemental information. Interested parties should contact the Office of Navigation Systems at CGNAV@uscq.mil with any questions or feedback.

LNM: 47/23

MERCHANT MARINER CREDENTIAL

The U.S. Coast Guard announced a new merchant mariner credential (MMC) set to launch on March 1, 2024. This milestone marks the first comprehensive revision of the mariner credential in nearly a decade and is strategically designed to enhance both quality of service and security within the Marine Transportation System (MTS). U.S. Coast Guard Marine Safety Information Bulletin (MSIB) 01-24, New Merchant Mariner Credential Passport Booklet Replacement, has been posted on the DCO's MSIB Site and announced at the National Maritime Center (CG-NMC)

Home Page (uscg.mil). Please visit these resources for more information on the credential.

LNM: 09/24

2024 Light List

2024 Light Lists are available on the USCG Navigation Center's website at: https://www.navcen.uscq.gov/light-list-annual-publication

Coast Guard Light Lists are a means for communicating aids to navigation information to the maritime public. The last government printed Light Lists were the 2024 editions.

While the Light Lists will no longer be available in government printed form, commercial reproductions may be available for purchase from maritime service providers.

Local Notice to Mariners will continue to advise Light List corrections and NAVCEN will continue to publish a compilation of corrections.

Complete versions of the 2024 Light Lists are updated weekly on the NAVCEN website and mariners should download applicable copies and updates as needed at: https://www.navcen.uscg.gov/weekly-light-lists

A summary of 2024 Light List corrections are available at: https://www.navcen.uscg.gov/light-list-summary-of-corrections

Guidance for use of electronic navigation publications onboard U.S. vessels can be found at: http://www.uscg.mil/hq/cgcvc/cvc/policy/policy_letters/543/CG-543_pol10-05.pdf

If the links above do not work, you should either copy and paste the links into your web browser or follow the LNM links from the Navigation Center LNM page at https://www.navcen.uscq.gov/local-notices-to-mariners-by-cq-district.

The Local Notice to Mariners, Light List, and Summary of Corrections are in Portable Document Format (PDF) and viewing them requires a PDF reader. PDF readers are readily available on the internet, generally free of charge.

If you have questions regarding this message, please contact the Navigation Center at https://www.navcen.uscg.gov/report-a-problem (use "LNMs, Charts, Chart Corrections, or Light Lists" as the subject from the pull down menu).

LNM: 03/24

U.S. Coast Pilot 6-NEW EDITION

PUBLICATION–National Oceanic Atmospheric Administration (NOAA)— U.S. Coast Pilot 6, Great Lakes and their connecting waterways, 54th Edition, 2024, has been issued and is ready for free download and weekly updates at https://nauticalcharts.noaa.gov/publications/coast-pilot/index.html.

Only Print-on-Demand (POD) bound copies are available for purchase; visit nauticalcharts.noaa.gov/publications/print-agents.html#coast-pilot. The 2024 Edition cancels the preceding 2023 Edition, and incorporates all previous corrections.

LNM: 16/24

USACE NOTICE TO NAVIGATION INTERESTS

Current Federal Channel conditions, shoaling, and the most recent channel surveys are available at the following Army Corps of Engineers web sites:

Buffalo: http://www.lrb.usace.army.mil/ Detroit: http://www.lre.usace.army.mil/ Chicago: http://www.lrc.usace.army.mil/ Rock Island: http://www.mvr.usace.army.mil/ St. Paul: https://www.mvp.usace.army.mil/

LNM: 28/12

GREAT LAKES - Great Lakes Water Levels

See Enclosure 1

The current and four week expected water level table for the Great Lakes, Connecting Channels and the St. Lawrence River, will be published in Enclosure 1 following SECTION VIII - LIGHT LIST CORRECTIONS of the Local Notice to Mariner or by visiting the link below:

https://www.lre.usace.army.mil/Missions/Great-Lakes-Information/Great-Lakes-Water-Levels/Water-Level-Forecast/Connecting-Channels-Forecast/

LNM: 32/20

LAKE ERIE – Fairport Harbor – Chart 14829

The Coast Guard has established a virtual AIS aid to navigation at the entrance of Fairport Harbor to assist in identifying recent shoaling within the channel. The aid (MMSI: 993682815) is labeled W SHOAL 2 and identifies the encroachment of shoaling on the western side of the channel less than 18.5ft water depth. The aid is for reference only and is positioned based on most recent survey data, and does not account for periodic variations in the position of the shoal. Mariners are urged to use caution while transiting the area.

LNM: 21/23

LAKE ST. CLAIR - St. Clair Cut-off LB "CO" LLNR 8590

The Coast Guard will be temporarily deploying a buoy of reduced size at St. Clair Cut-Off Preferred Channel Lighted Buoy "CO" (LLNR 8590) in Lake St. Clair, MI. The visual and operational radar range of the buoy will be reduced. The lighted signal range will remain unchanged. The temporary change is in response to delays in the permanent buoy's off-season refurbishment. Upon completion, the permanent buoy will be redeployed back on station. All mariners are requested to use caution while transiting the area.

LNM: 15/24

ST. MARYS RIVER - American Canal - Chart 14884

Northeast Pierhead Light (LLNR 14205) The U. S. Army Corps of Engineers will be relocating this light to the top of their new camera tower. As soon as the position and height of the light's new location is confirmed it will be advertised in Section VIII - Light List Corrections of the LNM.

LNM: 10/21

LAKE MICHIGAN - Seul Choix Point

The Coast Guard has received a report of soundings less then charted depth 3.5NM east/southeast of Seul Choix Point at position 45°53′18″N, 085°50′27″W. The area of reduced depth was reported on the east/west Manistique to Lansing Shoal recommended shipping route. Mariners are urged to use caution while transiting the area.

LNM: 06/24

LAKE MICHIGAN - Algoma

Algoma Light 1 (LLNR 20980) will be temporarily disestablished for marine construction operations on the south breakwater in Algoma, WI. A temporary flashing white light will be installed each night on the end of the breakwater to assist mariners in identifying the construction area. The permanent aid's anticipated reinstallation date is July 15th, 2024. Mariners are urged to use caution while transiting the area.

LNM: 26/24

LAKE SUPERIOR - Isle Royale

The Coast Guard has received a report of a partially submerged spar buoy at position 48°05′49″N, 088°44′12″W, on the north shore of Isle Royale just west of Hawk Island. Mariners are urged to use caution while transiting this area.

LNM: 25-24

LAKE SUPERIOR - Keweenaw - Chart 14972

Keweenaw Upper Entrance West Breakwater Light (LLNR 15115) was reported damaged and swept from its location on the breakwall. The approximately 20' metal tower is submerged in vicinity of the breakwater at an unknown position. All mariners are urged to use caution when transiting the area.

LNM: 12/23

SECTION II - DISCREPANCIES

This section lists all reported and corrected discrepancies related to Aids to Navigation in this edition. A discrepancy is a change in the status of an aid to navigation that differs from what is published or charted.

DISCREPANCIES (FEDERAL AIDS)

LLNR	Aid Name	Status	Chart No.	BNM Ref.	LNM St	LNM End
10035	Lake Huron Cut Lighted Buoy 1	OFF STA		D041-24	23/24	
13030	Munuscong Channel (Upbound) Junction Light ML	AIS INOP			21/24	
13070	Munuscong Channel (Upbound) Lighted Buoy 9	AIS INOP			05/24	
13125	Sailors Encampment Channel Lighted Buoy 21	AIS INOP			05/24	
13280	Middle Neebish South Range Rear Light	DAYMK MISSING		NGL068-24	28/24	
13475	West Neebish Channel (Downbound) Upper Range Rear Light	DAYMK MISSING			36/23	
13645	Sawmill Point Lighted Buoy 22	AIS INOP			05/24	
13695	Moon Island Lighted Buoy 13	AIS INOP			05/24	

13955	Upper Nicolet Range Front Light	DAYMK MISSING		21/24
13960	Upper Nicolet Range Rear Light	DAYMK MISSING	NGL004-24	26/23
14050	Six Mile Point Range Rear Light	DAYMK MISSING	S079-23	10/21
14880	Keweenaw Waterway Light 25	STRUCT DEST/TRLB	NGL047-24	19/24
15115	Keweenaw Upper Entrance West Breakwater Light	STRUCT DEST	S015-23	02/23
15175	Copper Harbor Light	LT IMCH	NGL081-24	33/24
15545	Red Cliff Point Lighted Buoy 4	LT EXT	NGL064-24	27/24
15840	Duluth Harbor Breakwater Isolated Danger Buoy	MISSING		29/24
17210	Canoe Channel Daybeacon 8	STRUCT DEST/TRUB		23/22

DISCREPANCIES (FEDERAL AIDS) CORRECTED

LLNR	Aid Name	Status	Chart No.	BNM Ref.	LNM St	LNM End
8400	Peche Island Range Front Light	WATCHING PROPERLY			36/24	36/24
13365	Lower Nicolet West Range Front Light	RELIGHTED			36/24	36/24
13370	Lower Nicolet West Range Rear Light	RELIGHTED			36/24	36/24
18415	Portage Lake North Pierhead Light	WATCHING PROPERLY			34/24	36/24
18875	Muskegon Hartshorn Light	WATCHING PROPERLY			35/24	36/24

DISCREPANCIES (PRIVATE AIDS)

LLNR	Aid Name	Status	Chart No. BNM F	Ref. LNM St	LNM End
4256	Cashelmara Jetty Light	LT IMCH		24/24	
4960	Sandusky Yacht Club Light 1	LT EXT	D026-24	18/24	
4965	Sandusky Yacht Club Light 2	LT EXT	D027-24	18/24	
5247	Johnson Island Light 1	LT EXT		36/24	
6015	Cooley Canal Front Range Light	STRUCT DEST		36/24	
6025	Toledo Water Works Intake Crib Lights	LT EXT	D034-24	20/24	
8892	ACOE LKSTC Water Sensor Buoy 1	MISSING	D059-24	26/24	
8905	St. Clair Municipal Park Entrance Buoy 1	MISSING		24/24	
8910	St. Clair Municipal Park Entrance Buoy 2	OFF STA		34/24	
8915	St. Clair Municipal Park Entrance Buoy 3	OFF STA		34/24	
8920	St. Clair Municipal Park Entrance Buoy 4	OFF STA		34/24	
8950	Black Creek Buoy 3	MISSING		34/24	
19860	Filtration Plant Breakwater South End Light	LT EXT		23/24	
19865	Filtration Plant Breakwater North End Light	LT EXT		23/24	
19931	Thirty-First Street Jetty Danger Lighted Buoy A	MISSING		23/24	
19932	Thirty-First Street Jetty Danger Lighted Buoy B	MISSING		23/24	
19933	Thirty-First Street Jetty Danger Lighted Buoy C	MISSING		23/24	
19934	Thirty-First Street Inner Jetty Light	LT EXT		23/24	
20470	Racine Launch Basin Entrance Light	LT EXT		22/24	
20490	Racine East Harbor Entrance Light 2	LT EXT		28/24	
20545	Racine Harbor Light 13	LT EXT		22/24	
20681	Lakeshore State Park Entrance Lt 1	LT EXT	M116-24	21/24	
20700	Milwaukee City South Pier No. 2 South Light	LT EXT	M165-24	24/24	
20729	South Shore Park Entrance Lighted Buoy 1	MISSING		21/24	
20730	South Shore Park Entrance Lighted Buoy 2	MISSING		21/24	

21405 Shipyard Island Marina North Dock LT IMCH M199-24 27/24 Light **DISCREPANCIES (PRIVATE AIDS) CORRECTED** LLNR Aid Name Status Chart No. BNM Ref. LNM St LNM End None **PLATFORM DISCREPANCIES** Position BNM Ref. LNM St LNM End Name Status None PLATFORM DISCREPANCIES CORRECTED Name Status Position BNM Ref. LNM St LNM End None SECTION III - TEMPORARY CHANGES and TEMPORARY CHANGES CORRECTED This section contains temporary changes and corrections to Aids to Navigation for this edition. When charted aids are temporarily relocated for dredging, testing, evaluation, or marking an obstruction, a temporary correction shall be listed in Section IV giving the new position. **TEMPORARY CHANGES** BNM Ref. LLNR Aid Name Status Chart No. LNM St LNM End 2105 Oswego Harbor West Channel Light 2 TRLB 14786 17/19 DISCONTINUED 2855 Black Rock Canal Light 15 12/24 Reduced Intensity 8240 William Livingstone Memorial Light 33/21 TRLT 9690 Grande Pointe Light 23 47/20 DISCONTINUED FOR West Neebish Channel (Downbound) 32/24 13710 DREDGING Lighted Buoy 10 DISCONTINUED FOR 14540 Little Lake Harbor Light 2 47/22 DREDGING DISCONTINUED 15220 Ontonagon Harbor East Breakwater Light 02/22 DISCONTINUED 16963 Driftwood Point Light 45/20 DISCONTINUED 20980 Algoma Light 1 25/24 **TEMPORARY CHANGES CORRECTED** LLNR Aid Name Status Chart No. BNM Ref. LNM St LNM End

None

PLATFORM TEMPORARY CHANGES

Position BNM Ref. LNM St LNM End Name Status

None

PLATFORM TEMPORARY CHANGES CORRECTED

Position LNM St Name Status BNM Ref. LNM End

None

SECTION IV - CHART CORRECTIONS

This section contains corrections to federally and privately maintained Aids to Navigation, as well as NOS corrections.

This section contains corrective actions affecting chart(s). Corrections appear numerically by chart number, and pertain to that chart only. It is up to the mariner to decide which chart(s) are to be corrected. The following example explains individual elements of a typical chart correction. Last Local Notice Source of Chart Chart Edition Horizontal Current Local Number Edition Date to Mariners Datum Reference Correction Notice to Mariners 12327 19-APR-97 Last LNM: 26/97 91st Ed. **NAD 83** 27/97 Chart Title: NY-NJ-NEW YORK HARBOR - RARITAN RIVER Main Panel 2245 NEW YORK HARBOR CGD01 (Temp) ADD NATIONAL DOCK CHANNEL BUOY 3 at 40-41-09.001N 074-02-48.001W - 1 Green can Object of Corrective Corrective Position Action Action (Temp) indicates that the chart correction action is temporary in nature. Courses and bearings are given in degrees clockwise from 000 true. Bearings of light sectors are toward the light from seaward. The nominal range of lights is expressed in nautical miles (NM) unless otherwise noted. 14786 15th Ed. 36/24 01-SEP-18 Last LNM: 40/17 **NAD 83** ChartTitle: SMALL-CRAFT BOOK CHART New York State Canal System (book of 61 Charts) Main Panel 1100 OSWEGO RIVER - MINETTO - -. Page/Side: -NOS LAST EDITION No new editions of chart 14786 will be published. It will be canceled on 04-Dec-24. Comparable or larger scale Electronic Navigational Chart (ENC) coverage is available. See "Cancellation of NOAA Paper and Raster Nautical Charts" in Section I of this LNM for details. A list of all canceled NOAA charts is at https://www.charts.noaa.gov/MCD/Dole.shtml. 14800 36/24 10th Ed. 01-SFP-05 Last LNM: 33/13 NAD 83 ChartTitle: Lake Ontario (Metric) Main Panel 1112 LAKE ONTARIO. Page/Side: N/A NOS LAST EDITION No new editions of chart 14800 will be published. It will be canceled on 30-Oct-24. Comparable or larger scale Electronic Navigational Chart (ENC) coverage is available. See "Cancellation of NOAA Paper and Raster Nautical Charts" in Section I of this LNM for details. A list of all canceled NOAA charts is at https://www.charts.noaa.gov/MCD/Dole.shtml. 14820 22nd Ed. 36/24 01-MAY-20 Last LNM: 48/19 **NAD 83** ChartTitle: Lake Erie Main Panel 1134 LAKE ERIE - -. Page/Side: -NOS LAST EDITION No new editions of chart 14820 will be published. It will be canceled on 30-Oct-24. Comparable or larger scale Electronic Navigational Chart (ENC) coverage is available. See "Cancellation of NOAA Paper and Raster Nautical Charts" in Section I of this LNM for details. A list of all canceled NOAA charts is at https://www.charts.noaa.gov/MCD/Dole.shtml. 14860 37th Ed. 36/24 01-MAY-16 Last LNM: 19/22 **NAD 83** ChartTitle: Lake Huron Main Panel 1312 LAKE HURON. Page/Side: A NOS LAST EDITION No new editions of chart 14860 will be published. It will be canceled on 30-Oct-24. Comparable or larger scale Electronic Navigational Chart (ENC) coverage is available. See "Cancellation of NOAA Paper and Raster Nautical Charts" in Section I of this LNM for details. A list of all canceled NOAA charts is at https://www.charts.noaa.gov/MCD/Dole.shtml. 14901 18th Ed. 36/24 01-AUG-20 Last LNM: 19/22 **NAD 83** ChartTitle: Lake Michigan (Mercator Projection) Main Panel 1361 LAKE MICHIGAN - -. Page/Side: -NOS LAST EDITION No new editions of chart 14901 will be published. It will be canceled on 30-Oct-24. Comparable or larger scale Electronic Navigational Chart (ENC) coverage is available. See "Cancellation of NOAA Paper and Raster Nautical Charts" in Section I of this LNM for details. A list of all canceled NOAA charts is at https://www.charts.noaa.gov/MCD/Dole.shtml. 14902 32nd Ed. 01-NOV-20 36/24 Last LNM: 19/22 **NAD 83** ChartTitle: North end of Lake Michigan, including Green Bay

Main Panel 1362 NORTH END OF LAKE MICHIGAN INCLUDING GREEN BAY - -. Page/Side: -

NOS

LAST EDITION No new editions of chart 14902 will be published. It will be canceled on 30-Oct-24. Comparable or larger scale Electronic Navigational Chart

(ENC) coverage is available. See "Cancellation of NOAA Paper and Raster Nautical Charts" in Section I of this LNM for details. A list of all canceled NOAA charts is at https://www.charts.noaa.gov/MCD/Dole.shtml.

14961 13th Ed. 01-FEB-16 Last LNM: 36/19 NAD 83 36/24

ChartTitle: Lake Superior (Mercator Projection)

Main Panel 1499 LAKE SUPERIOR. Page/Side: A

NOS

LAST EDITION No new editions of chart 14961 will be published. It will be canceled on

30-Oct-24. Comparable or larger scale Electronic Navigational Chart (ENC) coverage is available. See "Cancellation of NOAA Paper and Raster Nautical Charts" in Section I of this LNM for details. A list of all canceled NOAA charts is at https://www.charts.noaa.gov/MCD/Dole.shtml.

SECTION V - ADVANCE NOTICES

This section contains advance notice of approved projects, changes to aids to navigation, or upcoming temporary changes such as dredging, etc.

Mariners are advised to use caution while transiting these areas.

SUMMARY OF ADVANCED APPROVED PROJECTS

Approved Project(s) Project Date Ref. LNM
None

Advance Notice(s)

LAKE ERIE - Black Rock Canal - Buffalo NY

The Coast Guard is permanently disestablishing Black Rock Canal Light 15 (LLNR 2855) in Buffalo, NY. The light is currently not operational.

LNM: 11/24

LAKE ERIE - Willis Crib - Erie PA

The Coast Guard is permanently disestablishing Willis Crib Isolated Danger Buoy "DW" (LLNR 3492) in Erie, PA. The operation of Willis Crib Dock Light (LLNR 3490) will not change.

LNM: 11/24

LAKE ERIE - Detroit - CHART 14854

The Coast Guard will be changing the operation of the sound signal on Detroit River Light (LLNR 6885) from operating continuously, to Mariner Radio Activated Sound Signal (MRASS) year-round. The sound signal would be activated by keying the microphone five or more times on VHF FM channel 83A / 157.175MHz.

LNM: 50/23

LAKE ERIE - Sandusky Channel

The Coast Guard will be changing the operation of Sandusky Straight Channel Buoy 15 (LLNR 4665) from a permanent unlighted buoy to a seasonally lighted buoy. The buoy will be lighted from Apr 14th to Dec 7th annually, and will display a FI G 2.5s characteristic.

LNM: 19/24

SECTION VI - PROPOSED CHANGES

Periodically, the Coast Guard evaluates its system of aids to navigation to determine whether the conditions for which the aids to navigation were established have changed. When changes occur, the feasibility of improving, relocating, replacing, or discontinuing aids are considered. This section contains notice(s) of non-approved, proposed projects open for comment. SPECIAL NOTE: Mariners are requested to respond in writing to the District office unless otherwise noted (see banner page for address).

PROPOSED WATERWAY PROJECTS OPEN FOR PUBLIC COMMENT

Proposed Project(s) <u>Closing</u> <u>Docket No.</u> <u>Ref. LNM</u>

None

Proposed Change Notice(s)

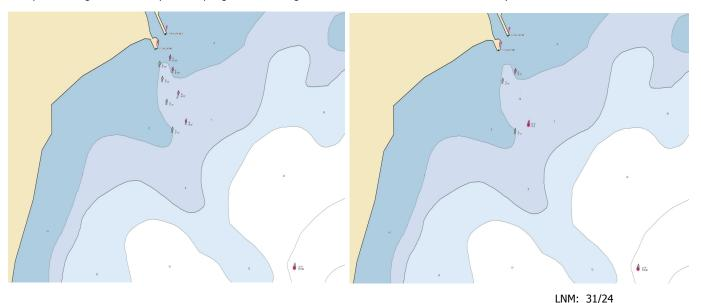
LAKE MICHIGAN - Green Bay - Cedar River

The Coast Guard is evaluating the redesign of the entrance channel at the Cedar River in Western Green Bay, WI. The number of aids to navigation in the channel will be reduced from eleven to seven. The remaining aids will be renamed in order to better identify progression through the channel. The following list of changes is being proposed:

- Cedar River Entrance Lighted Buoy 1 will remain unchanged.
- Cedar River Buoy 4 will be renamed Cedar River Lighted Buoy 2, and the previously unlighted buoy will be lit with a flashing red light.
- Cedar River Buoy 3 will remain unchanged.
- Cedar River Buoy 5 will be permanently disestablished.
- Cedar River Buoy 6 will be permanently disestablished.

- Cedar River Buoy 9 will be renamed Cedar River Buoy 5.
- Cedar River Buoy 10 will be renamed Cedar River Buoy 4.
- Cedar River Buoy 11 will be permanently disestablished.
- Cedar River Buoy 12 will be permanently disestablished.
- Cedar River Light 2 will be renamed Cedar River East Pierhead Light. The operation of the light and daymarks will remain unchanged.
- Cedar River Pierhead Light will be renamed Cedar River West Pierhead Light. The operation of the light and daymarks will remain unchanged.

Anticipated changes would take place in spring of 2025 during the seasonal establishment of the waterway.



For any comments or questions on these proposed changes please contact:

The Ninth District Aids to Navigation manager at Brian D. Hawkins 2@uscg. mil or call (206) 815-0913.

LNM: 30/13

SECTION VII - GENERAL

This section contains information of general concern to the Mariners. Mariners are advised to use caution while transiting these areas.

Waterways Analysis and Management System

The Ninth Coast Guard District will be reviewing the following waterways thoughout the Great Lakes Region. The study focuses primarily on aids to navigation in the waterway. Public comments are an important tool in this process so that we can provide the adequate markings and the right mix of signals to a waterway for safe navigation. Comments on the below listed waterways can be sent to Brian.D.Hawkins2@uscg.mil or by calling (206) 815-0913. You may also complete the survey attached to the Local Notice to Mariner and either email it or mail it to: Commander (dpw), Ninth Coast Guard District, 1240 East Ninth St., Cleveland, Ohio 44199.

The following waterways will be evaluated for the duration of calendar year 2024 and will be accepting comment until 31Dec2024:

Sackets Harbor (LLNR 1755-2024.9) Buffalo Harbor/Black Rock Canal (LLNR 2665-3360) Dunkirk Harbor (LLNR 3365-3492) Erie Harbor (LLNR 3495-3696) Conneaut Harbor (LLNR 3700-3735) Ashtabula Harbor (LLNR 3740-3830) Fairport Harbor (LLNR 3835-3955)

LNM: 11/24

GREAT LAKES - Marine Events

Marine events such as races, parades, regattas, and fireworks displays are frequently held in the Great Lakes region. Advance information on specific events is contained in enclosure (2) of this publication. The public is reminded to listen to the local broadcast notice to mariners for the most up-to-date information on a marine event. Mariners are advised that some events may require temporary aids to navigation that are not displayed

GREAT LAKES - Marine Events

on a chart or in the Light List, and that they should exercise additional caution while operating in the vicinity of a scheduled marine event.

INM: 24/13

LAKE ONTARIO - Little Sodus Bay - Chart 14800

There is an uncharted breakwall along the shore extending from the west side of Little Sodus Bay entrance to the boat ramp of West Barrier Bar County Park. The breakwall is unmarked and unlit. Visibility of the breakwall may be impacted due to high water. All mariners are requested to transit the area with caution.

LNM: 19/23

LAKE ONTARIO - Crescent Beach Breakwater

A series of breakwater barriers are being constructed in Lake Ontario near Crescent Beach, to the east of Sodus Point, NY. Work will be conducted from 01 April 2024, to 30 November 2024 between the hours of 0500 to 2000. Hours are dependent on weather conditions. Construction vessels can be hailed on VHF Channel 16. Inquiries related to the project can be directed to Mr. Glenn Roet at (315) 575-6091. All mariners are advised to stay clear of workboats, barges, floating or submerged equipment in the operational work area between floating navigation buoys detailed below and the shoreline.

1 N43°16'21.77817" W76°57'52.20335"

2 N43°16'20.93870" W76°57'46.38712"

3 N43°16'20.17974" W76°57'41.15137" 4 N43°16'19.26083" W76°57'36.11887"

5 N43°16'17.99008" W76°57'30.33037"

6 N43°16'16.95743" W76°57'25.59050"

11 N43°16'26.91154" W76°56'44.64137"

12 N43°16'29.34557" W76°56'39.60362"

13 N43°16'31.87966" W76°56'34.99165"

14 N43°16'33.90231" W76°56'31.32131"

LNM: 14/24

LAKE ERIE - OH - Ashtabula Harbor - Chart 14836

A submerged breakwater was constructed in Ashtabula harbor. It is connected to the existing East Breakwater. The submerged breakwater is connected to the East Breakwater at the first angle point of the East Breakwater, as entering the harbor, from the lake. All elevations referenced are referred to Low Water Datum (LWD), IGLD 1985.

The center line of the submerged breakwater approximately follows the same azimuth as the first segment of the East Breakwater, in a south easterly direction, for approximately 1000', then slightly bends to the east for another two segments, for approximately 500'.

The first 1000' (Area "A") has a crest design height of -2.0' with a crest width of 9', and a footprint of approximately 150', with the next 100' transitioning to the dimensions in the next item.

The final 400 (Area "B") has a crest height of -5.0', with a crest width of 9', and a footprint of approximately 50'.

The coordinates, in decimal degrees, are as follows:

1. 41.918447801N 80.790362308W

2. 41.916367139N 80.788014301W

3. 41.916189406N 80.787730327W

4. 41.916026216N 80.787424318W

5. 41.915640784N 80.786454826W 6. 41.916242815N 80.783904852W

All mariners are requested to transit the area with caution.

LNM: 17/23

LAKE ERIE - Cleveland Harbor - Chart 14839

Submerged obstructions were reported and confirmed in location 41° 29.380' N, 081° 41.906' W (NAD83) on the Cuyahoga river's left descending bank just east of the Columbus Road Bridge. The USACE completed a hydrological survey on 07 December 2023, which identified four obstructions on the river's bottom believed to be sections of steel corrugated bulkhead originating from a nearby retaining wall. The failed sections settled at the bottom of the river approximately 20 feet into the navigational channel and were measured to be between 18-21 feet from the water's surface. Marines may contact the Sector Eastern Great Lakes Command Center with any questions by phone at 716-843-9596. The most current USACE Hydrographic Survey data can be found on their website here: Buffalo District Maps and Charts (army mil). All mariners are requested to transit the area with extreme caution.

LNM: 51/23

LAKE ERIE- Rocky River

Shoaling has been reported at the mouth of the Rocky River and throughout its entirety, exceeding 5 feet above low water datum inside the main channel. Of major note, the turning basin located at the mouth of the river on the west bank measures in areas at less than one foot. The latest U.S. Army Corps of Engineers hydrological survey can be found online via links above. All mariners are requested to transit the area with caution.

LNM: 08/24

LAKE ERIE - Lorain Harbor

From 10 Aug 2024 to 15 Oct 2024 Dean Marine and Excavating will be conducting dredging operations in Lorain. Hours of operation are 24 hours a day 7 days a week. Anne Marie and West Wind can be contacted on VHF channels 13, 16 and 79. All mariners are requested to transit the area with caution.

LNM: 30/24

Page 10 of 14 Coast Guard District 9

LAKE ERIE - Vermilion River

From 12 Aug 2024 to 3 Nov 2024 Michels Construction will be performing Diving Inspection and Sheet Pile wall construction in the Vermilion River between Erie Lagoon and Vermilion Municipal docks, along the shores of Wakefield MetroPark. Operations will be 10 hours a day, 6 days a week. All mariners are requested to transit the area with caution.

LNM: 32/24

LAKE ERIE - Port Clinton

From 01 Sep 2024 to 01 Oct 2024 GEO. Gradel will be dredging in Port Clinton OH. Hours of operation are from 0700 to 1900 Monday through Saturday. Tug Prairieland can be contacted on VHF channels 7, 10, and 16. All mariners are reuested to transit the area with caution.

NM: 35/24

LAKE ERIE - Maumee River

From 08 Jan 2024 to 31 Oct 2025 Mark Haynes Construction will be conducting island restoration of the Clark and Delaware/Horseshoe islands on the Maumee River near river mile 9. Hours of operation are from 0700 to 1700 Monday to Thursday. Two temporary causeways are constructed between the shore and islands that block the side channel at the following locations.

- 1. Immediately downstream of the Maumee River Yacht Club.
- 2. Walbridge Park Boat launch.

Boaters entering the river should fallow alternate routes marked by temporary buoys. For more information, please visit: https://www.toledoport.org/projects/clark-and-delawarehorseshoe-islands-restoration-projects/

LNM: 08/24

LAKE ERIE - Monroe

From 01 July 2024 to 01 Oct 2024 Dean Marine and Excavating will be dredging in Monroe MI. Hours of operation are 24 hours a day 7 days a week. Tug West Wind and Dredge Louise can be contacted on VHF channels 16 and 79. All mariners are requested to transit the area with caution.

LNM: 26/24

DETROIT RIVER - Belle Isle Intake

From 15 Apr 2024 to 15 Oct 2024 Dean Marine and Excavating will conducting shoreline rehabilitation near the intake point Belle Isle. Hours of operation are from 0600 to 1900 7 days a week. Vessels can be contacted on VHF channels 16 and 79. All mariners are requested to transit the area with caution.

LNM: 14/24

DETROIT RIVER - Rouge River

From 24 Apr 2024 to 15 Sep 2024 Great Lakes Dock and Materials will be conducting mechanical dredging and capping in the Lower Rouge River. Hours of operation 12 Hours a day Monday thru Saturday. Barge Jacqueln, Tug Duluth and Tug Tracy Lynn can be contacted on VHF channels 16 and 18. All mariners are requested to transit the area with caution.

LNM: 17/24

LAKE HURON - Bay City

From 5 Sep 2024 to 15 November 24 Ryba Marine will be conducting maintenace dredging in the Saginaw River. Hours of operation are 24 hours a day 7 days a week. Tug Kathy Lynn can be contacted on VHF channels 13 and 16. All mariners are requested to transit the area with caution.

LNM: 35/24

ST. MARYS RIVER - Neebish Channel

From 01 May 2024 to 01 Sep 2024 Roen Salvage Company will be conducting maintenance dredging in the Middle Neebish and West Neebish channels. Hours of operation are 24 hours a day 7 days a week. Tug David R Schanock can be contacted on VHF channels 7, 12 and 16. All mariners are requested to transit the area with caution.

LNM: 18/24

STRAITS OF MACKINAC

From 01 May 2024 to 01 October 2024 Kokosing Industrial Inc will be conducting stone laying over exposed sections of the new American Transmission Company 138V submarine power cables installed in 2021. Hours of operation are 24 hours a day 7 days a week. Tugs Nancy Anne, Champion, General, WM. Boyd, Shirley Ann and crew boat Timmy V can be contacted on VHF channels 13 and 16. All mariners are requested to maintain 500 yards away from survey vessels and to transit the area with caution.

LNM: 18/24

STRAITS OF MACKINAC

The Gray and Pape will be conducting an archaeological diver investigation of unidentified lake bottom targets in the Straits of Mackinac Restricted Navigation Area on behalf of Enbridge Energy 5 Sep 2024 – 25 Sep 2024. A small Remotely Operated Vehicle, the vessel Karen J, and scientific divers will be utilized. The Karen J and associated divers can be contacted on VHF channels 13 and 16. All mariners are requested to maintain 500 yards away from survey vessels and to transit the area with caution.

LNM: 34/24

LAKE MICHIGAN - New Buffalo Harbor - Chart 14905

Shoaling has been reported near the middle of the channel immediately inside the break wall in New Buffalo Harbor, MI. The actual water depth is currently significantly below the charted depth. Mariners are urged to use caution when transiting the area. For further details, contact Sector Lake Michigan at (414) 747-7182 or VHF channel 16.

LNM: 15/22

LAKE MICHIGAN - Port Sheldon - Chart 14932

LAKE MICHIGAN - Port Sheldon - Chart 14932

Shoaling has been reported near Pigeon Lake at the Port Sheldon entrance. The actual water depth is currently significantly below the charted depth. Mariners are urged to use caution when transiting the area. For further details, contact Sector Lake Michigan at (414) 747-7182 or VHF channel 16.

LNM: 15/23

LAKE MICHIGAN - Manistee

Shoaling has been reported in Lake Manistee in position 44-15.41N, 086-18.76W. All mariners are requested to transit the area with caution. For further details, contact Sector Lake Michigan at (414) 747-7182 or VHF channel 16.

LNM: 15/24

LAKE MICHIGAN - Saugatuck

From 5 June 2024 to 31 Aug 2024 the King Company Inc will be coducting hydraulic dredging in the outer channel of Saugatuck MI. Hours of operation are 24 hours a day 7 days a week. Dredge Barry J can be contacted on VHF channels 16, 18 and 73. Submerged dredge pipe will be lying on the lake floor, marked by orange round buoys every 500 feet. (2) white buoys will be seen North and South of the dredge. The white buoys indicate winch anchor locations. The disposal area starts south of the pier 4,900' and runs for an additional 1,600' south. The primary contact will be the Superintendent Robert Lister. His cell number is listed below. During rough seas, our pipe pontoon will be floating outside of the channel. It is bright yellow, 25'x8'x6' and has (2) flashing lights on each end that come on at night.

LNM: 23/24

LAKE MICHIGAN - Muskegon Channel - Chart 14906

The Coast Guard has received reports that the depths at the entrance to Muskegon Lake are less than the charted depths. All mariners are requested to transit the area with caution.

LNM: 17/23

LAKE MICHIGAN - Gary Indiana

From 5 June 2024 to 30 Oct 2024 Geodynamics, an NV5 Company will be conducting hydrographic survey in support of nautical chart updates. The survey area has nearshore work off Gary, In, Michigan City, In, ~4-8 nmi work off Highland Park, IL, and further offshore work ~9-20 nmi offshore of Chicago, IL. Surveys will be conducted 24 hours a day, 7 days a week, on the RV Substantial and 12 hours a day, 7 days a week on the RV Benthos. The RV Benthos is a 30 ft Armstrong aluminum catamaran survey vessel operating multibeam sonar. Provide ½ nautical mile distance when possible. Mariners are urged to transit at their slowest safe speed in the vicinity of the survey vessels to minimize wake. All survey vessels have AIS and will monitor VHF channels 16/13.

LNM: 22/24

LAKE MICHIGAN - Whihala Beach

Whoazone has established a waterborne obstacle course at the Whihala Beach that will be in operation from 10 June 2024 to 25 August 2024. It is requested that all traffic remain outside the designated area and transit the area with caution. Contact Sector Lake Michigan at (414) 747-7182 or Whoazone general manager at (219)234-2615.

LNM: 16/24

LAKE MICHIGAN - Indiana Harbor Canal

There is an obstruction on the south side of the Federal channel at the Indiana Harbor Canal in East Chicago, Indiana at the location of the former Canal St. bridge.

LNM: 16/24

LAKE MICHIGAN - Indiana Harbor Canal

From 3 Sep 2024 to 15 Dec 2024 Roen Salvage will be conducting dredging. Hours of operation are 24 hours a day 7 days a week. Tug David R. Schanock can be contacted on Vhf channels 7 and 16. All mariners are requested to transit the area with caution.

LNM: 35/24

LAKE MICHIGAN - Sheboygan River - Chart 14922

Shoaling has been reported in entrance of the Sheboygan River in the vicinity of 43-44.928N, 087-42.170W AND 43-44.936N, 087-42.110W. The actual water depth is currently significantly below the charted depth. Mariners are urged to use caution when transiting the area. For further details, contact Sector Lake Michigan at (414) 747-7182 or VHF channel 16.

LNM: 24/22

LAKE MICHIGAN - Kenosha

From 15 July 2024 to 31 Aug 2024 Great Lakes Dock and Material will be conducting breakwater repair in Kenosha Harbor. Hours of operation are 24 hours a day 7 days a week. Vessels onscene can be contacted on VHF channels 16 and 18. All mariners are requested to transit the area with caution.

LNM: 28/24

Lake Michigan - Milwaukee River

From 5 Aug 2024 to 5 Nov 2024 Coleman Engineering will be conducting sediment sampling and borings in the Milwaukee River from North Ave Dam south confluence, Menominee River east to confluence, KK River from W. Becher St east and North to confluence, and Inner/Outer Harbor. Hours of operation are from 0700 to 1800 Monday thru Friday. All mariners are requested to transit the area with caution.

LNM: 31/24

LAKE MICHIGAN - Milwaukee

From 01 Aug 2024 to 31 Dec 2024 Great Lakes Dock and Material will be conducting South Shore breakwater repair. Hours of operation are 24

Page 12 of 14 Coast Guard District 9

LNM: 36/24

04 September 2024

LAKE MICHIGAN - Milwaukee

hours a day 7 days a week. Barge Justin Avery, Tug George F. Bailey and Tug Fischer Hayden can be contacted on VHF channels 16 and 18. Mariners should use extreme caution when transiting the area and maintain 25ft from equipment and work area. (4) danger buoys will outline the work area on the landside of the existing breakwater. Do Not Enter Work Area. Please have positive contact with equipment, marine equipment will be located near the south shore breakwater – North Section in Lake Michigan. The work areas are directly east of South Shore Yacht Club. Equipment includes crane barge, excavators, material barges and tug boats.

LNM: 35/24

LAKE MICHIGAN - Green Bay

From 3 Sep 2024 to 31 Oct 2024 the King Company will be conducting hydraulic dredging in Green Bay Channel. Hours of operation are 24 hours a day 7 days a week. Dredge BuxtonII can be contacted on VHF channels 16, 18, and 73. Submerged dredge pipe will lie on the lake floor, marked by orange round buoys every 500 feet. (2) white buoys will be seen North and South of the dredge. The white buoys indicate winch anchor locations. The disposal is in the East Cell of Cat Island. The primary contact will be the Superintendent Joseph Martin. His cell number is listed below. During rough seas, our pipe pontoon will be floating outside of the channel. It is bright yellow, 25'x8'x6' and has (2) flashing lights on each end that come on at night.

LNM: 35/24

LAKE MICHIGAN

SAILDRONE, INC. is conducting fisheries research with two Uncrewed Surface Vehicles (USVs), called "SAILDRONE Explorers" in Lake Superior for the period of time from August 22 through 15 October 2024. SAILDRONE Explorers are 23 ft in length, 16 ft tall, orange in color, have a white all around light on top of the wing, and are marked "SAILDRONE". Saildrone vehicles are uncrewed, 23 feet long and 16 feet above the waterline. The vehicles are wind propelled and solar powered with limited maneuverability during survey operations. All mariners are requested to maintain 500 meters distance from research vessels and to transit the area with caution. Questions can be directed to Julia Paxton phone: 510-722-6070, email: missioncontrol@saildrone.com.

LNM: 35/24

LAKE SUPERIOR - Little Lake Harbor - Chart 14961

Shoaling has been reported in the entrance of Little Lake Harbor exceeding 5 feet above low water datum near the channel edges. Some cross sections of the channel are shoaled nearly the full width to 2 feet or more above low datum. The harbor should not be considered as a functional harbor or refuge. All mariners are requested to transit the area with caution.

LNM: 47/22

Lake Superior - Marquette MI

Shoaling has been reported at the south pier of the LS&I Iron Ore facility in Marquette MI. The actual water depth is currently significantly below the charted water depth. All mariners are requested to use caution when transiting the area.

LNM: 31/24

LAKE SUPERIOR - Cornucopia Wisconsin Harbor

From 18 Aug 2024 to 05 Sept 2024 Viking marine will be conducting hydraulic dredging. Please contact the dredge operator on station 78 if necessary. The pipeline route will be from the inner harbor running to the north side beach. There will be approximately 4,500' of pipeline. The pipeline will be marked every 500' with bright orange buoys. The disposal site will consist of a raised piece of plastic pipe placed on a yellow pontoon tank. The pontoon tank will have 4 orange flashing lights during night operations. We encourage ALL boaters to stay at least 250' away from the yellow disposal pontoon. Please do not go near the pontoon. There will be pipeline inside the channel. Please proceed with caution.

LNM: 34/24

LAKE SUPERIOR - Keweenaw

Survey work is to be conducted within approximately 10 miles of shore along the western Keweenaw Peninsula between the Keweenaw Waterway Upper Entrance and Ontonagon, MI from September 09, 2024 through September 13, 2024. A 25' x 7' autonomous surface vessel will be operating at speeds between 4-8 knots during daylight hours. Mariners are advised to transit the area with caution. A crewed vessel overseeing the work will be in the same general vicinity and can be reached on VHF Channel 16 or by phone at (906) 748-1353; secondary contact number (906) 370-7466.

LNM: 35/24

LAKE SUPERIOR - Duluth/Superior Harbor

From 05 Aug 2024 to 05 Sept 2024 J.F. Brennan Company will bedredging in the Duluth/Superior Harbor. Hours of operation 24 hours a day Monday through Friday. M/V Glenn Green can be contacted on VHF channels 13 and 16. All mariners are requested to transit the area with caution.

LNM: 32/24

SECTION VIII - LIGHT LIST CORRECTIONS

An Asterisk *, indicates the column in which a correction has been made to new information

(1) No.	(2) Name and Location	(3) Position	(4) Characteristic	(5) Height	(6) Range	(7) Structure	(8) Remarks	
22073	WDNR Lower Green Bay Long Tail Point Water Quality Monitoring Buoy 1	44-36-51.004N 088-00-32.795W	Fl Y 4s				Maintained from Sep.1 to Dec.1. Private Aid.	36/24
*	*	*	*	*	*	*	*	

Page 13 of 14 Coast Guard District 9

) -	(2) Name and Location	(3) Position	(4) Characteristic	(5) Height	(6) Range	(7) Structure		(8) Remarks
03	WDNR Lower Green Bay Long Tail Point Water Quality Monitoring Buoy 2	44-35-57.480N 087-59-41.820W	FI Y 4s				Maintai Dec.1. Private	ined from Sep.1 to 36/2 Aid.
	*	*	*	*	*	*		*
			ENCLO	SURES				
	(1) LNM Section I	I - Special Notices						
1-Gr	reat Lakes Water Levels						LNM:	06/22
N1/A	(2) LNM Section I	II - Discrepancies						
N/A							LNM:	19/19
N/A	(3) LNM Section I	III - Temporary Chan	ges and Tempor	ary Change	s Correcte	d		
NA							LNM:	19/19
N/A		IV - Chart Correction	ıs					
,							LNM:	19/19
N/A		V - Advance Notices						
							LNM:	19/19
N/A	(6) LNM Section V	VI - Proposed Chang	jes					10/10
	(7) LNM Section V	VII - General					LNM:	19/19
1-Ma	arine Events	VII - Gelleral						
	urrent Ninth District Bridge	e Maintenance/Activition	es					
3-W	aterway Analysis and Man	agement System Surv	/ey				LNM:	19/19
	(8) LNM Section \	VIII - Light List Corre	ections					
N/A							LNM:	19/19

J. P. Hickey, RADM U. S. Coast Guard Commander, Ninth Coast Guard District

GREAT LAKES, CONNECTING CHANNELS AND ST. LAWRENCE RIVER WATER LEVELS AND DEPTHS

Expected water levels on the Great Lakes, Connecting Channels and the St. Lawrence River are given in inches above (+,0) or below (-,0) Low-Water Datum (LWD,0). LWD is a plane of reference on a navigation chart, also known as Chart Datum. LWD elevations shown below are given in International Great Lakes Datum, 1985 (IGLD 1985,0).

	Fam. 2004	Low Water	Expe	ected Levels (inch	evels (inches above or below Low Water Datum,0)			
	Forecast Point	Datum	Current	Week 1	Week 2	Week 3	Week 4	
	Font	IGLD 1985	30-Aug	6-Sep	13-Sep	20-Sep	27-Sep	
GREAT LAKES	·							
Lake Ontario		243.3	28	27	25	24	22	
Lake Erie		569.2	40	38	37	36	34	
Lake St. Clair		572.3	39	38	36	36	34	
Lake Michigan-Huron		577.5	24	24	23	22	21	
Lake Superior		601.1	11	11	10	10	10	
ST. LAWRENCE RIVER								
Above Long Sault Dam	0	237.9	28	25	24	24	22	
Above Iroquois Dam	1	240.3	19	16	15	14	12	
Ogdensburg	2	242.4	29	27	25	24	22	
Alexandria Bay	2.1	243.0	27	26	24	23	21	
Head of river at Cape Vincent	3	243.3	28	27	25	24	22	
DETROIT RIVER								
Lake Erie at Pelee Passage	4	569.2	40	38	37	36	34	
Mouth of River at Gibraltar	5	569.5	41	39	38	36	35	
Fort Wayne	5.1	571.1	43	41	40	39	38	
Head of River above Belle Isle	6	572.0	40	38	37	36	35	
ST. CLAIR RIVER								
Mouth of River at St. Clair Flats	7	572.3	39	38	36	36	34	
Algonac	8	572.8	41	40	39	38	36	
St. Clair	9	574.4	32	32	31	30	29	
Blue Water Bridge	10	576.2	31	30	30	29	28	
Head of River at Fort Gratiot	11	577.2	27	26	25	24	24	
Lake Huron Approach Channel	12	577.5	24	24	23	22	21	
ST. MARYS RIVER								
Mouth of River at Detour	13	577.5	24	24	23	22	21	
West and Middle Neebish	14	577.8	22	21	20	19	19	
Head of Little Rapids	15	578.4	20	20	19	18	17	
U.S. Slip	16	578.7	19	18	18	17	16	
Above Locks	17	600.4	14	14	13	13	13	
Head of River at Point Iroquois	18	601.1	11	11	10	10	10	

UNDERSTANDING THE FORECAST

Available water depth is determined for a location by adding (if+) or subtracting (if-) the amount from the above table to the appropriate channel depth shown in the profile Connecting Channel Depths Graphic or to water depths shown on National Oceanic and Atmospheric Administration (NOAA) navigational charts.

CAUTION

Depths so determined are representative of a still water surface elevation, disturbed by neither wind nor other causes. Depths, however, may be reduced or increased as much as several feet for short periods due to these disturbances, or when sections of channels develop shoals. Vessel masters should refer to "Local Notice to Mariners" for extent of shoaling and scattered bedrock projections in all channels. Ice conditions can have a dramatic impact on actual channel depth and can lead to large short-term water level fluctuations. Ice information can be found at the National Ice Center's website.

FOR FURTHER INFORMATION CONTACT:	FOR MORE INFORMATION VISIT:	WATER LEVEL INFORMATION SUPPLIED BY:
Detroit District Corps of Engineers	Detroit District Great Lakes Homepage	NOAA, National Ocean Service
477 Michigan Avenue	International Joint Commission	SSMC4, STATION 7523
Detroit MI, 48226	Great Lakes Information Network	1305 East-West Hwy
1-888-694-8318 ex. 1	NOAA Tides and Currents	Silver Spring, MD 20910-3233
email: hhpm@usace.army.mil	U.S. Coast Guard - District 9	(301) 713-2902

GREAT LAKES-MARINE EVENT-SAFETY ZONES-SECURITY ZONES

Events listed below are those events that may have accompanying special local regulations.

Location	Name of Event	Date / Time	<u>POC</u>	<u>Tel #</u>	
Morristown, NY.	Brockville Yacht Club	15 May - 15 Oct	1730-2030	Jason VanBlitterswyk	
Onieda Lake in Sylv	Boat Parade (Chicken Wing Run)	9/21/2024	0900-2100	Ryan Hall	(315) 271-4745
LAKE ONTARIO					
Sodus Bay, NY	Breakwater Barrier Construction Project outside Sodus	: 1 Aug- 31 Oct	0700-2000	Glen Roet	315-564-6784
Rochester, NY	Thistle Sailboat Fall Frontier Regatta	7-8 Sep	1100-1400	William Dexter	585-461-2422
Rochester, NY	RYC 2024 High School Sailing Program	13 Mar-10 Nov	various	Peter Mendick	585-342-5511
Rochester, NY	Genesee Yacht Club Tuesday Night Racing	21 May - 17 Sep	1730-2000	Kenny Fourspring	814-746-2183
Rochester, NY	Genesee Yacht Club Saturday Morning Racing	25 May - 5 Oct	1000-1300	Kenny Fourspring	814-746-2183
Rochester, NY	Genesee Yacht Club Scotch Bonnet Light Race	23-24 Aug	1700-1700	Kenny Fourspring	814-746-2183
Rochester, NY	RYC 2024 One Design and Offshore Racing Series	14 May - 14 Oct	various	Peter Mendick	585-342-5511
Niagara Falls, NY	Red Bull Niagara Swoop	04SEP24-07SEP24	0000-1830	Joe Kazar	518-859-6946
Rochester, NY	Head of Genessee Regatta	12OCT24-16OCT24	0600-1800	Liana Spencer	585-967-8683
LAKE ERIE					
Buffalo, NY	China Light Series (Tuesday Night Series), Buffalo Harb	21 May - 3 Sep	1810-2130	Laura Redding	716-574-0540
Buffalo, NY	Wednesday Night Series, Buffalo Harbor Sailing Club R	22 May - 4 Sep	1810-2130	Laura Redding	716-574-0540
Buffalo, NY	Last Chance Regatta, Buffalo Harbor Sailing Club Race	11-Sep-24	1030-1430	Laura Redding	716-574-0540
Buffalo, NY	Die Hard Series, Buffalo Harbor Sailing Club Race Seaso	: 11 Sep -25 Sep	1810-2130	Laura Redding	716-574-0 <u>540</u>
Buffalo, NY	Head of the Niagara	13-Oct-24	0700-1400	Ian Suchan	716-604-5156
Cleveland, OH	28th Annual Head of the Cuyahoga Regatta	21-Sep-24	0500-1700	Jen Forbes	(216)308-4183
Cleveland, OH	Blazing Paddles Paddlefest 2024	15 September 2024	10:00 a.m 3:00 p.m.	James Ridge	216-496-3763
Cleveland, OH	Blazing Paddles Paddlefest 2024	15 September 2024	1000-1500	James Ridge	216-496-3763
Conneaut, OH	Conneaut Area Chamber of Commerce - Perch and Pils	: 1 September 2024	9:00 p.m 11:00 p	. George Augustine	724 923-6602
Cleveland, OH	28th Annual Head of the Cuyahoga Regatta	21 September 2024	4:30 a.m 5:30 p.r		216-308-4183
Cleveland, OH	Dragon Boat Festival	21 September 2024	6:30 a.m 4:30 p.r	r Janet Leopold	440-371-9436

LAKE ST. CLAIR/St. Clair River

LAKE MICHIGAN & Green Bay

LAKE SUPERIOR

N/A



Marine Safety Information Bulletin

Commander Ninth Coast Guard District Prevention Division 1240 E. 9th Street Cleveland, OH 44199 MSIB Number: 003-24 Date: August 23, 2024 Contact: LCDR Jason Radcliffe

Phone: (206) 820-3336

Email: jason.a.radcliffe2@uscg.mil

Autonomous Unmanned Watercraft on the Great Lakes

The Ninth Coast Guard District is issuing this Marine Safety Information Bulletin to bring awareness to autonomous unmanned vessels operating on the Great Lakes.

The Great Lakes provides an ideal environment for unmanned autonomous vessels to conduct a myriad of scientific and research missions. Federal and State agencies, educational institutions, and technology developers are utilizing autonomous unmanned vessels to, for example, identify toxic algae blooms near drinking water intakes, monitor fish populations, and chart navigable channel depths.

While these vessels may provide useful service contributions, their increasing presence and diversity of form, shape, and function brings an added layer of complexity for other vessels navigating on the Great Lakes. Below are some suggested precautions that all mariners, vessel owners and operators should consider while planning an outing or transit.

Stay Informed: Research vessel deployment and operations are communicated to the U.S. Coast Guard and are advertised to the public via:



Broadcast Notice to Mariners (BNM) on VHF Channel 16.

BNM textual format:

https://www.navcen.uscg.gov/broadcast-notice-to-mariners

Ninth District *Local Notice to Mariners* (LNM): https://www.navcen.uscg.gov/local-notices-to-mariners-main

Subscribe to receive BNM's and/or LNM's weekly to your email: https://www.navcen.uscg.gov/subscribe-email-rss-feeds

<u>Maintain Navigational Awareness:</u> These vessels operate on the surface, underwater, or both and each vessel differs drastically in autonomy, anti-collision capability, and maneuverability. The safest approach is to regard these as hazards to navigation and once sighted- make all possible attempts to keep clear.

To aid mariners in sighting and avoidance, the common identifiers of autonomous unmanned watercraft(s) include the following vessel characteristics:

- A flashing white or yellow light
- Retro-reflective markings
- Markings that identify craft as UNMANNED
- Yellow or Orange paint scheme
- Radar reflector and/or Automatic Identification System (AIS)

If you have any questions concerning this matter, please contact Lieutenant Commander Jason Radcliffe at (206) 820-3336.





RESEARCH EQUIPMENT IN WATER

Lake Superior Region August 22nd to October 15th, 2024

SAILDRONE, INC. will operate two Uncrewed Surface Vehicles called "Saildrones" in collaboration with the United States Geologic Survey's (USGS) Great Lakes Science Center (GLSC) to study fish populations in Lake Superior waters. Two vehicles will be launched from the vicinity of Washburn, WI on or after August 22nd and transit through all areas of Lake Superior including Thunder Bay and Black Bay. Both vehicles will be recovered in mid-Oct. 2024.

Vessels are requested to transit the area with caution, and remain greater than 500 meters away from the research equipment.

Saildrones are wind-propelled Uncrewed Surface Vehicles that carry important oceanographic research instrumentation. USVs are controlled from shore via satellite communications and monitored 24/7 by Saildrone Mission Control.

Color: Orange

Light: white all-round light

Radar Reflector: Yes

Notation: "SAILDRONE"

• Height: 16 ft above water line

• Length: 23 ft; Width: 3 ft

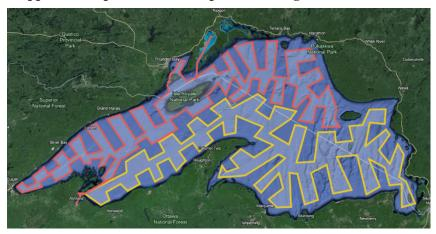
• Draft: 6 ft, Avg. speed: 2.5 kts

• GPS / AIS / Cameras: Yes

Saildrone Explorer Class USV



Approximate planned Lake Superior coverage for the two USVs.



SAILDRONE MISSION CONTROL

(510) 722-6070 missioncontrol@saildrone.com

SCIENCE CONTACTS

Pete Esselman <u>pesselman@usgs.gov</u> mobile: 734-546-5698

Dan Yule <u>dyule@usgs.gov</u>

Research Vessel Kiyi mobile: 715-209-6468



INTEROFFICE COMMUNICATION

04 September 2024

TO: Natural resource agency personnel and mariners operating on Lake Superior

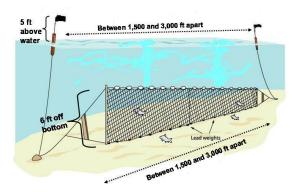
FROM: Shawn P. Sitar, Fisheries Research Biologist, Marquette Fisheries Research

Station, Fisheries Division

SUBJECT: R/V Lake Char operations offshore at Klondike Reef, Lake Superior 22-27

September 2024

This is a note to inform you that we will be conducting a lake trout gill net survey aboard the Research Vessel *Lake Char* at Klondike Reef (SW of Caribou Island), Lake Superior starting 22 September and should finish by 27 September. We will be setting bottom set gill nets that are 1,200-1,500 ft long, extend about 6 feet from the bottom and are set overnight. Our sampling stations are generally less than 300 deep at the reef complex. Our nets are marked with black and orange flagged staff buoys that are labeled with our agency identification.



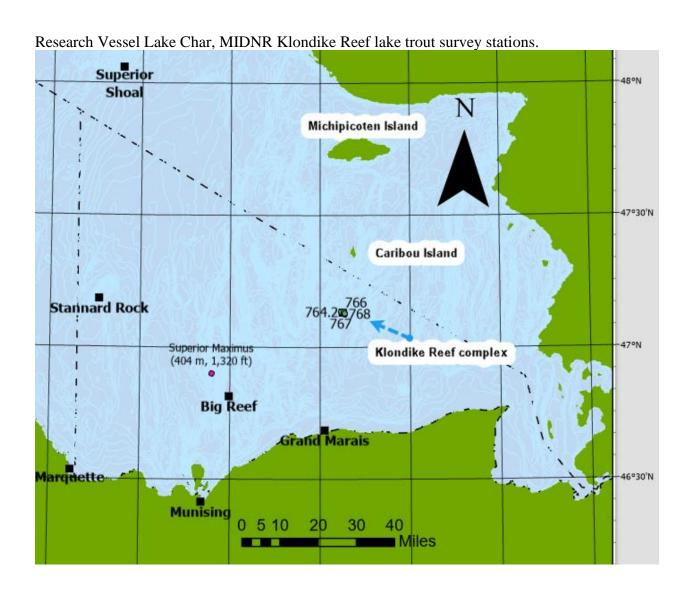
Attached are the cruise schedule, map, and sampling station coordinates for this lake trout survey. Note that weather conditions may delay the sampling dates. Please provide copies of this cruise schedule to all pertinent personnel. Please note that we can be reached via MIDNR 800 MHz Radios on our primary radio channel on Zone B, FIMARQT, or via marine radio

channel 16. Our radio call sign is *R/V Lake Char*. We can also be reached on the vessel via cell phone number 906-458-6925.

If you have any questions regarding our sampling schedule, please feel free to contact me by email at sitars@michigan.gov or by cell phone at (906)-235-1581. Thank you for your cooperation.

2024 Klondike Reef lake trout survey schedule for Marquette Fisheries Research Station (MFRS), Fisheries Division, Michigan Department of Natural Resources.

MIDNR-	MIDNR-R/V Lake Char 2024 Klondike Reef lake trout survey station positions.						
Dates	un	С	Station_no	site	latitude	longitude	
09/22	1	09/27/2024	764.1	Klondike Reef Usfws N (2023)	47° 7.74 ' N	85°52.1'W	
09/22	-	09/27/2024	764.2	Klondike Reef USFWS S (2023)	47°7.92′N	85 ° 52.12 ' W	
09/22	-	09/27/2024	765	Dawson's shoal	47 ° 8.08 ' N	85 ° 52.61 ' W	
09/22	-	09/27/2024	766	London Shoal	47°8.12′N	85°51.89′W	
09/22	1	09/27/2024	767	Yukon Reef	47 ° 7.55 ' N	85°51.34′W	
09/22	-	09/27/2024	768	The Skagway	47 ° 7.79 ' N	85°51.62′W	







RESEARCH EQUIPMENT IN WATER

Lake Superior August 1 to August 12, 2024

Monterey Bay Aquarium Research Institute (MBARI) and US Geological Survey (USGS) will operate one Autonomous Underwater Vehicle to study fish populations in Lake Superior waters. The vehicle will be launched from Munising, MI on August 1 and will traverse offshore transects throughout the survey area. The vehicle will be recovered on or around August 12.

VESSELS ARE REQUESTED TO TRANSIT THE AREA WITH CAUTION AND REMAIN GREATER THAN 200 METERS AWAY FROM THE RESEARCH EQUIPMENT IF SPOTTED.

The autonomous underwater vehicle is battery powered, carries important fisheries acoustic research instrumentation, and is controlled from shore and monitored 24/7 through satellite/cellular communications. It remains underwater while moving but comes to the surface periodically to communicate with shore.

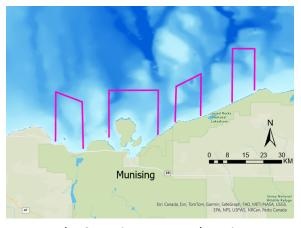
Color: Orange & yellow Light: Red light on mast; Reflective tape on hull Radar Reflector: No Notation: "MBARI"

Length: 10 ft & Width: 1 ft



Height: 10 inches above water line Draft: N/A Avg. speed: 2 kts GPS / AIS / Cameras: No

AIS identifiers: N/A



Lake Superior transect locations.

USGS CONTACT

Peter Esselman pesselman@usgs.gov

Mobile: (734) 546-5698

MBARI CONTACT

Brian Kieft <u>bkieft@mbari.org</u>

Mobile: (831) 334-7658

CURRENT NINTH DISTRICT BRIDGE MAINTENANCE/ACTIVITIES Local Notice to Mariner Week [36/24]

Note: Short-term bridge maintenance closures and various activities may only be published through Broadcast Notice to Mariners* and may not be included in the Local Notice to Mariners*. Mariners should both *listen* to Broadcast Notice to Mariners (BNM) and *read* Coast Guard Local Notice to Mariners (LNM) available by clicking <u>HERE</u> for the most recent and complete marine information.

* Broadcast Notice to Mariners issued on VHF-FM Marine Channels 16 &22 [Subscribe Here]

* Local Notice to Mariners [Subscribe Here]

To Subscribe to Bridge Maintenance & Activities Summary email click here.

There is a Microsoft Teams meeting with the US Coast Guard, Mariners, and Bridge Owners being held on the last Wednesday of every month at 1300 ET, and **YOU** are welcome to join in. **Join on your computer or mobile app.** Click here to join the meeting **Or call in (audio only)** +1 410-874-6742,,515305017# Phone Conference ID: 515 305 017#

PUBLIC NOTICES FOR 9th District BRIDGES: https://www.navcen.uscg.gov/D9BN

Please contact us with any questions or concerns:

Blair Stanifer (216) 902-6086 or William.B.Stanifer@uscg.mil

Lee Soule (216) 902-6085 or Lee.D.Soule@uscg.mil

Michael Walker (216) 902-6087 or Michael.O.Walker2@uscg.mil

FAX: (216) 902-6088

Commander (dpb) Ninth Coast Guard District 1240 E. 9th St. Room 2047B Cleveland, Ohio 44199-2001

FEDERAL REGULATIONS DOCKET STATUS

<u>Regulations.gov</u> enter the USCG - docket number in the search window to review all comments and documents associated with the project.

USCG-2023-0185 - FR – Sandusky Bay – to Command for Approval

USCG-2024-0018 - FR -Cherry Street Bridge, Milwaukee River - Pending Legal Review

USCG-2024-0407 - TD - Manitowoc, WI - Pending Legal Review

GREAT LAKES REGION

GREAT LAKES, Drawbridge Delay Reports, Chart 14500

Mariners are requested to submit Reports of Drawbridge Signal/Operations Delays directly to the Ninth Coast Guard District Bridge Branch using the attached form. Reports of signal or drawbridge delays have been processed by Coast Guard Marine Safety Offices in recent years but will now be processed and traced by the Bridge Branch. Reports may be sent by mail, e-mail, or by fax. The mailing address and fax number are on the form.

[08/05] [34/12]

GREAT LAKES, Drawbridge Civil Monetary Penalty Adjustments for Inflation, Chart 14500

DHS adjusts for inflation its civil monetary penalties for 2024, in accordance with the Federal Civil Penalties Inflation Adjustment Act Improvements Act of 2015 and Executive Office of the President (EOP) Office of Management and Budget (OMB) guidance. DHS is also accounting for additional civil monetary penalties that the U.S. Coast Guard is statutorily authorized to collect. The new penalty amounts will be effective for penalties assessed after June 28, 2024 whose associated violations occurred after November 2, 2015.

The Coast Guard is authorized to assess nearly 150 penalties involving maritime safety and security and environmental stewardship that are critical to the continued success of Coast Guard missions. Various statutes in titles 14, 16, 19, 33, 42, 46, and 49 of the U.S.C. authorize these penalties. Titles 33 and 46 authorize the vast majority of these penalties as these statutes deal with navigation, navigable waters, and shipping. For a more detailed discussion of the civil monetary penalties assessed by the Coast Guard, see the 2016 IFR preamble at 81 FR 42992. To view the full document, visit 89 FR 53849. Bridges: New penalty is \$53,516.00 (for each violation, per day, and/or per vessel).

ST. LAWRENCE SEAWAY

NY STATE CANAL SYSTEM

(Everything West of St. Johnsville, NY)

NY - NEW YORK STATE CANAL SYSTEM - Erie Canal - Chart 14786

From March 15, 2024, through **January 31, 2025**, daily, contractors will utilize scaffolding and man lifts above low steel of the E144C I-390 Bridge at mile 258.65 and the E144D I-390 Bridge at mile 258.68 over the Erie Canal.

[42/23]

NY - NEW YORK STATE CANAL SYSTEM - Erie Canal - Chart 14786

From May 6 through **August 31, 2024**, between the hours of 0700 and 1700, Monday through Friday Snooper trucks will be washing the all the bridges from the E-29 Lansing Road Bridge at Mile 74.94 to the E-52 Erie Boulevard Bridge at Mile 115.08 over the Erie Canal. Spotters will warn of approaching vessels and move the man lift to allow vessels to pass. Mariners should avoid driving through or under clean falling water from the bridge.

[11/24]

NY - NEW YORK STATE CANAL SYSTEM - Erie Canal - Chart 14786

From June 10, through **November 8, 2024**, between the hours of 0600 and 2100, daily, a 30-foot Harcon will be inspecting all bridges from E101 Leach Road Bridge at Mile 221.01 to E211 County Road 5 Bridge at Mile 304.13 over the Erie Canal. The Harcon will monitor VHF-FM marine Channel 16 and will move to accommodate vessels if a 30-minute advance notice is provided. [17/24]

NY - NEW YORK STATE CANAL SYSTEM - Cayuga - Seneca Canal - Chart 14786

From July 7, through **September 30, 2024**, scaffolding that hangs approximately 6-feet below low steel will be installed under one half of the S6, Ovid Street Bridge at Mile 8.65, over the Cayuga – Seneca Canal. [18/24]

NY - NEW YORK STATE CANAL SYSTEM – Erie Canal, Cayuga – Seneca Canal, and Oswego Canal, Chart 14876

From May 20 through **September 27, 2024**, between the hours of 0730 and 1700, Monday through Friday a 35-foot Harcon will be inspecting the bridges between the E-64 Brewerton Road Bridge at Mile 150.85 and the E-92 Armitage Road Bridge at Mile 205.59 over the Erie Canal, including the S1 US 20 Bridge at Mile 2.97 to the S10 Gorham Street, Mile 11.71, over the Cayuga-Seneca Canal, and the O05 Humansville Road Bridge, over

the Oswego Canal. The Harcon will move with a 30-minute advance notice. Mariners should provide advance notice on VHF -FM Marine Channel 16. [18/24]

NY - NEW YORK STATE CANAL SYSTEM – Erie Canal, Cayuga – Seneca Canal, and Oswego Canal, Chart 14876

From May 20 through **August 31, 2024**, between the hours of 0800 and 2000 daily, contractors will be utilizing snooper trucks to wash the underside of all bridges from the E-99 CSXT Railroad Bridge at Mile 219.94 through E-212 Marshal Road Bridge at Mile 305.63 over the Erie Canal. Spotters will warn works of approaching vessels and move the man lift to allow vessels to pass. Mariners should avoid navigating under large amounts of falling water. [20/24]

NY - NEW YORK STATE CANAL SYSTEM - Erie Canal - Chart 14786

From September 29, 2024, through **October 1, 2024**, inspectors will install scaffolding under the E-101 Leach Road Bridge at Mile 221.01 over the Erie Canal that extends approximately 6-feet below low steel under one half of the bridge.

[21/24]

NY - NEW YORK STATE CANAL SYSTEM - Erie Canal - Chart 14786

From July 8, 2024, through **November 30, 2024**, scaffolding will be installed under the E-234 Transit Road Bridge at Mile 320.97 over the Erie Canal that hangs approximately 3-feet below low steel. [24/24]

NY - NEW YORK STATE CANAL SYSTEM - Erie Canal - Chart 14786

From March 1, 2025, through **June 30, 2025**, scaffolding will be installed under the E-234 Transit Road Bridge at Mile 320.97 over the Erie Canal that hangs approximately 3-feet below low steel. [24/24]

NEW YORK STATE CANAL SYSTEM – NY – Erie Canal – Chart 14786 – Proposed Bridge Construction

The U. S. Coast Guard is requesting mariner and public input regarding the proposed construction of the Route 34 Bridge, Bridge E-83, across Mile 188.87 of the Erie Canal near the towns of Brutus and Cato in Cayuga County, New York. The proposed replacement bridge would have a vertical clearance of 25.64-feet throughout the entire width of the navigation channel and a horizontal clearance of 261.00-feet bank-to-bank with the center 154.00-feet designated as the navigation channel. All elevations are based upon Low Water Datum (LWD), elevation 374.00-feet, Barge Canal Datum (BCD), and referenced to elevation 337.55-feet, BCD. Additionally, temporary cofferdams would be placed in the waterway to facilitate the proposed removal of the existing structure and construction of the permanent replacement structure. These cofferdams, however, are not expected to interfere with the navigation channel. The complete Public Notice including a map of the location, and plans for the proposed bridge can be viewed and printed from the U.S. Coast Guard Navigation Center's web site at https://www.navcen.uscg.gov/public-notices-for-bridges-active-by-district?district=9&subdistrict=n or by calling, emailing or mailing a request to the Coast Guard project manager, Mr. Michael Walker, Commander (dpb), Ninth Coast Guard District, 1240 E. 9th St., Room 2047, Cleveland, OH 44199, (216) 902-6087, or michael.o.walker2@uscg.mil. Comments received will be made part of the case record until October 4, 2024.

[36/24]

LAKE ONTARIO

NY - LAKE ERIE - Rochester Harbor - Chart 14815

On **September 15, 2024**, between the hours of 0745 and 0930, the O'Rourke Bridge at Mile 1.25 over the Genesee River will be secured to masted navigation in conjunction with the Rochester Marathon. Vessels able to pass under the bridge without an opening may do so at any time. [16/24]

LAKE ERIE - MAHONING RIVER - NIAGARA RIVER- ALLEGHENY RIVER

NY - LAKE ERIE - Buffalo Harbor - Chart 14833

From January 1 through **March 31, 2025**, the Canadian National International Railroad Bridge at mile 3.8 over the Black Rock Canal will be secured to masted navigation for maintenance. Vessels able to pass under the bridge without an opening may do so at any time.

[30/23]

NY - LAKE ERIE - Niagara River - Chart 14833

From August 28, 2023, through **July 26, 2026**, scaffolding that extends approximately 3-feet below low steel will be installed under the South Grand Island Bridge at Mile 3.40 and the North Grand Island Bridge at Mile 18, both over the Niagara River. A 16-foot by 32-foot materials barge and a 4-foot by 40-foot temporary dock will be used under the bridges.

[32/23]

OH - LAKE ERIE - Cleveland Harbor - Chart 14839

From June 1, 2024, through **September 30, 2026**, daily scaffolding will be installed under the I-490 Bridge at mile 4.79 over the Cuyahoga River that hangs approximately 4-feet below low steel. Snooper vehicles and manlifts will be used. Spotters will warn workers of approaching vessels and move the manlift to allow vessels to pass.

[43/23]

NY - LAKE ERIE - Niagara River - Chart 14833

From June 15 through **September 30, 2024,** between the hours of 0700 and 1600, Monday through Friday. A 100- foot by 34-foot barge will be washing the South Grand Island Bridge at Mile 3.40 and the North Grand Island Bridge at Mile 18, both over the Niagara River. Mariners should avoid passing under clean falling water. The barge will monitor VHF-FM Marine Channel 16 and will make passing arrangements with vessels as needed.

[16/24]

OH - LAKE ERIE - Toledo Harbor - Chart 14847

On **September 15, 2024**, between the hours of 1000 and 1130, the Martin Luther King Jr. Memorial Bridge at Mile 4.30 over the Maumee River will be secured to masted navigation in conjunction with the ProMedica Be Fast Event. Vessels able to pass under the bridge without an opening may do so at any time. [21/24]

OH - LAKE ERIE - Cleveland Harbor - Chart 14839

On **October 5, 2024**, between the hours of 0700 and 1400, the Carter Road Bridge at Mile 2.43 over the Cuyahoga River will be secured to masted navigation in conjunction with the Towpath Marathon. Vessels able to pass under the bridge without an opening may do so at any time. [23/24]

OH - LAKE ERIE - Toledo Harbor - Chart 14847

From July 17, 2024, through March 31, 2025, a 60-foot by 60-foot barge will be working at the Martin Luther

King Jr. Memorial Bridge at Mile 4.30 over the Maumee River. The barge will move to accommodate larger vessels if provided a 3-hour advance notice directly to the barge on VHF-FM Marine Channel 16. Additionally, from December 1, 2024, through March 31, 2025, scaffolding/containment will be installed that hangs approximately 3-feet below low steel of the bridge bascule spans; however, the scaffolding will allow the bridge to operate normally.

[29/24]

OH - LAKE ERIE - Cleveland Harbor - Chart 14839

On **September 9, 2024**, between the hours of 0700 and 1700, inspectors will utilize a Snooper truck under the Willow Avenue Bridge at mile 1.02 over the Old River Channel of the Cuyahoga River. The bridge will require a 1-hour advance notice to clear the inspectors and open the bridge. Advance notice should be provided directly to the drawtender.

[32/24]

*****REVISED****

OH - LAKE ERIE - Toledo Harbor - Chart 14847

From August 14 through **November 30, 2024**, between the hours of 0700 and 1600, Monday through Friday a 30-foot by 90-foot barge will be working at the Martin Luther King Jr. Memorial Bridge at Mile 4.30 over the Maumee River. The barge will monitor VHF-FM Marine Channel 16 and passing arrangements can be made directly with the Great Lakes Concrete Restoration Barge. [33/24] [34/24]

OH - LAKE ERIE - Cleveland Harbor - Chart 14839

On **September 9, 2024**, between the hours of 0800 and 1600, the North Coast Pedestrian Bridge at the mouth of the North Coast Harbor will require a 1-hour advance notice for openings while inspectors use a man lift and small vessel to inspect the bridge. Mariners should provide advance notice directly to the drawtender. [34/24]

OH - LAKE ERIE - Cleveland Harbor - Chart 14839

From January 20 through **March 15, 2025**, the Eagle Avenue Bridge at Mile 2.80 over the Cuyahoga River will be secured to masted navigation and a 180-foot by 52-foot barge will be positioned under the drawspan to facilitate the removal of the bridge. Vessels able to pass under the bridge without an opening and around the barge may do so at any time.

[36/24]

DETROIT RIVER - LAKE ST. CLAIR - ST. CLAIR RIVER - RIVER ROUGE

*****REVISED****

MI - DETROIT RIVER - Main Channel - Chart 14848

From November 1, 2022, through **December 1, 2024**, contractors will be constructing the Gordie Howe International Bridge at mile 16.7 over the Detroit River. No equipment will be placed in the water. Overhead work will have temporary steady burning yellow lights to mark new construction. A moving platform with quick flashing red lights and orange or red ball fenders on the bottom four corners with a safety net that hangs approximately 15-feet below low steel will be constructing the bridge. Mariners should avoid passing directly under the platform at any time. Snooper type vehicles will be utilized on the bridge throughout construction. Spotters will warn of approaching vessels and move the man lift to allow vessels to pass. When construction is completed and all equipment removed, the final vertical clearances for the bridge will be 152-feet for the center 100-feet of the navigation channel. No less than 137-feet of vertical clearance will be available at the channel limits. Vertical clearances are based on IGLD85.

[47/20] [07/22] [02/24] [30/24]

NOTE: Over the water construction is basically complete and extensions to construction have been issued to accommodate demobilization of equipment.

MI – SAINT CLAIR RIVER – Chart 14852

From June 14, 2024, through **December 20, 2025**, scaffolding that hangs approximately 4-feet below low steel will be installed under the Blue Water Bridge at Mile 39.1 over the St. Clair River. Steady burning yellow lights will warn mariners of the temporary reduction in clearances.

[22/24]

MI - DETROIT RIVER - Main Channel - Chart 14848

The Coast Guard has received a report that a 32-foot-long catwalk fell from the U.S. side of the Gordie Howe Bridge at Mile 16.7 over the Detroit River. The submerged catwalk's position is unknown, so it is a possible underwater obstruction to vessels passing the bridge.

[36/24]

LAKE HURON

*****REVISED****

MI - LAKE HURON – Saginaw River – Chart 14867

From April 19, through **November 30, 2024**, the Independence Street Bridge at Mile 3.88, over the Saginaw River will have two barges 80-foot by 40-foot or smaller working under the bridge. If needed the barges will move with a 2-hour advance notice. Mariners should provide advance notice for the barges by calling 608-425-0171.

[17/23] [47/23] [17/24]

MI - LAKE HURON - Saginaw River - Chart 14867

From December 1, 2024, through **March 31, 2025**, the Independence Bridge, mile 3.88, over the Saginaw River will be secured to masted navigation. Vessels able to pass under the bridge without an opening may do so at any time. Two 80x40-foot barges will be working under the bridge, and they will move if a 2-hour advance notice is provided by calling 608-425-0171. During the winter the ice will be degraded due to the movement of barges and the ice under the bridge should be considered unsafe for pedestrians or vehicles. [21/24]

MI - LAKE HURON - Saginaw River - Chart 14867

From December 1, 2024, through **March 31, 2025**, the Lafayette Street Bridge at Mile 6.78, over the Saginaw River will be secured to masted navigation. Vessels able to pass under the bridge without an opening may do so at any time. Additionally, starting on October 1, 2024, two 80x40-foot barges will be working under the bridge, and they will move if a 2-hour advance notice is provided by calling 608-425-0171. During the winter, the ice will be degraded due to the movement of barges and the ice under the bridge should be considered unsafe for pedestrians or vehicles.

[30/24]

*****REVISED****

MI - LAKE HURON - Saginaw River - Chart 14867

From December 15, 2024, through **November 30, 2025**, a cofferdam will be installed at the Lafayette Street Bridge at Mile 6.78, over the Saginaw River that measures approximately 60-feet by 95-feet, that reduces the navigation channel by 2-feet on either side leaving approximately 146-foot channel available for vessels. The red pier lights will be moved to the cofferdam sides to show the temporary reduction in horizontal clearance. [33/24] [34/24]

SAINT MARY'S RIVER

MI - LAKE MICHIGAN - St Joseph River - Chart 14930

From December 16, 2024, Through **April 7, 2025**, and again from December 16, 2025, Through April 7, 2026, the Twin Cities Bicentennial Bridge at Mile 1.30, over the St. Joseph River, will be secured to masted navigation for maintenance. Vessels able to pass under the bridge without an opening may do so at any time. [32/24]

MI - LAKE MICHIGAN - St Joseph River - Chart 14930

On **September 4, 2024**, between the hours of 0800 and 1100, the CSX Railroad Bridge at mile 0.67 over the Saint Joseph River will be secured to masted navigation for maintenance. Vessels able to pass under the bridge without an opening may do so at any time.

[34/24]

LAKE MICHIGAN – MICHIGAN CITY & INDIANA HARBOR & GARY HARBOR

IN - LAKE MICHIGAN - Indiana Harbor Canal - Chart 14927

From November 2 through **November 17, 2024**, and again from December 7 through **December 21, 2024**, on each Saturday at 0001 through each Sunday at 2359, the Elgin, Joliet, and Eastern Railroad Bridge at Mile 0.68 over the Indiana Harbor Canal will be secured to masted navigation. Vessels able to pass under the bridge without an opening may do so at any time.

[52/23]

IN - LAKE MICHIGAN – Michigan City – Chart 14927

On **September 4, 2024**, between the hours of 0800 to 1600, inspectors will utilize snooper trucks under the Franklin Street Bridge at Mile 0.50 over Trail Creek. Spotters will warn of approaching vessel and move the manlift to allow vessels to pass under the bridge. A 20-minute advance notice of arrival is required for bridge openings to allow inspectors to clear equipment from the bridge.

[31/24]

IN - LAKE MICHIGAN - Indiana Harbor Canal - Chart 14927

On September 5 and **September 6, 2024**, between the hours of 0800 to 1600, inspectors will utilize snooper trucks under the Dickey Road Bridge at Mile 1.21 and the Indianapolis Boulevard Bridge over the Indiana Harbor Canal. Spotters will warn of approaching vessel and move the manlift to allow vessels to pass under the bridge. A 20-minute advance notice of arrival is required for bridge openings to allow inspectors to clear equipment from the bridge.

[31/24]

LAKE MICHIGAN - CALUMET RIVER & LITTLE CALUMET RIVER

*****REVISED****

IL - LAKE MICHIGAN - Calumet Harbor - Chart 14927

From September 7, 2023, through **December 9, 2024**, scaffolding will be installed under the Indiana Avenue Bridge at Mile 10.80 (CORPS MILE 322.3) over the Little Calumet River that hangs approximately 1-foot below low steel.

[34/23] [19/24]

IL - LAKE MICHIGAN - Calumet Harbor - Chart 14927

The Coast Guard has received a report that the lights on the Norfolk Southern Railroad Bridge at Mile 12.49 over the Little Calumet River are extinguished.
[27/24]

*****REVISED****

[34/24] [35/24]

IL - LAKE MICHIGAN - Calumet Harbor - Chart 14927

From September 2 through **October 4, 2024**, between the hours of 0600 to 1800, Monday through Friday a 30-foot by 40-foot barge will be working at the following bridges repairing bridge fendering: 92nd Street Bridge at Mail 0.76 (CORPS MILE 332.5), the 95th Street Bridge at Mile 1.09 (CORPS MILE 332.1), the 100th Street Bridge at Mile 1.78 (CORPS MILE 331.4), and the 106th Street Bridge at Mile 2.58 (CORPS MILE 330.6) over the Calumet River. The barge will monitor VHF-FM Marine Channel 16 and will move with a 2-hour advance notice of arrival.

<u>CHICAGO RIVER – MAIN RIVER CHANNEL, NORTH BRANCH, NORTH SHORE CHANNEL, AND SOUTH BRANCH AND SOUTH FORK OF SOUTH BRANCH</u>

IL - LAKE MICHIGAN - Chicago Harbor - Chart 14927

From July 22 through **September 20, 2024**, between the hours of 0600 and 1800, Monday through Saturday a 30-foot Harcon will be inspecting the following groups of bridges in Chicago and Calumet Harbors: 95th Street Bridge at Mile 1.09 (CORPS MILE 332.1) to the Indiana Avenue Bridge at Mile 10.80 (CORPS MILE 322.3) over the Calumet and Little Calumet Rivers, the South Western Avenue Bridge at Mile 6.7 (CORPS MILE 320.6) and the South Cicero Avenue Bridge at Mile 10.0 (CORPS MILE 317.3) over the Chicago Sanitary and Ship Canal and All bridges over the Chicago River including all its branches. [20/24]

CALUMET SAG CHANNEL

*****REVISED****

IL - LAKE MICHIGAN - Calumet-SAG Channel - Chart 14927

From February 20, 2024, through **November 1, 2024**, scaffolding that hangs approximately 6-feet below low steel will be installed under one half of the 127th Street Bridge at Mile 18.81 (CORPS MILE 314.2) over the Calumet-SAG Channel. A 40-foot by 50-foot barge will be used at the bridge and will move if provided a 30-minute advance notice of arrival on VHF-FM marine Channel 16. [03/24] [04/24] [10/24]

CHICAGO SANITARY AND SHIP CANAL, KANKAKEE RIVER & ROCK RIVER

(Lake Michigan to Mile 36.2/291.1)

*****REVISED****

IL - LAKE MICHIGAN - Chicago Sanitary and Ship Canal - Chart 14927

From January 15, through August 31, 2025, scaffolding will be installed that hangs approximately 3-feet below low steel of the South-Central Avenue Bridge at mile 11.1 (CORPS MILE 316.2) over the Chicago Sanitary and Ship Canal.

[03/24] [23/24]

IL - LAKE MICHIGAN - Chicago Sanitary and Ship Canal - Chart 14927

From September 30 through **October 4, 2024**, between the hours of 0700 and 1800 each day, inspectors will utilize snooper trucks under the 9th Street Bridge at Mile 34.6 (CORPS MILE 292.7) over the Chicago Sanitary and Ship Canal. Spotters will warn of approaching vessels and move to allow vessels to pass. [34/24]

LAKE MICHIGAN – WEST

*****REVISED****

WI - LAKE MICHIGAN - Milwaukee Harbor - Chart 14924

From March 25 through **November 27, 2024**, between the hours of 0700 and 1700, Monday through Friday, two barges 70-feet by 50-feet or smaller will be painting the Holton Street Bridge, mile 2.84, over the Milwaukee River. Containment will hang from low steel of the bridge to the barge deck. The barges will move to accommodate vessels if a 2-hour advance notice is provided by calling 262-366-5121. [11/24] [31/24]

WI - LAKE MICHIGAN - Manitowoc Harbor - Chart 14922

From May 30, 2024, through **September 10, 2024**, The Eighth Street Bridge, mile 0.29 and the Tenth Street Bridge, mile 0.43, over the Manitowoc River at Manitowoc, Wisconsin shall open on signal, except that from 0700 to 0800 and 1100 to Noon. and again from 1600 to 1700 weekdays (except Federal Holidays), the bridges do not need to open for vessels. From 2200 to 0400 daily the bridges will open on signal if provided a 2-hour advance notice of arrival from vessels by calling 920-686-6910. The Eighth Street Bridge, mile 0.29 will be operated remotely by the Tenth Street Bridge Drawtender. During this test deviation comments will be received by emailing lee.d.soule@uscg.mil. [22/24]

*****REVISED****

WI - LAKE MICHIGAN - Milwaukee Harbor - Chart 14924

From July 22, 2024, through **October 31, 2024**, one bridge leaf of the Cherry Street Bridge at Mile 2.29 over the Milwaukee River will be secured to masted navigation while the other bridge leaf operates normally for the passage of vessels. From November 1, 2024, through April 1, 2025, both leaves will be secured to masted navigation. Vessels able to pass under the bridge without an opening may do so at any time. Between the hours of 0600 and 1700, Monday through Saturday, three barges, 60-foot by 80-foot or smaller will be working at the bridge, the barges will monitor VHF-FM Marine Channel 16 and move if a 3-hour advance notice is provided. Mariners may also provide advance notice by radio or by calling 312-735-1639. [24/24] [29/24]

WI - LAKE MICHIGAN - Milwaukee Harbor - Chart 14924

From September 9th through **September 16, 2024**, between the hours for 0700 and 1900, daily one leaf of the Kilbourn Avenue Bridge at Mile 1.70 over the Milwaukee River will be secured to masted navigation while a 40-foot by 40-foot barge works under that leaf to replace the center locks. The barge will move to accommodate larger vessels with a 3-hour advance notice provided directly to the barge on VHF-FM Marine Channel 16. [36/24]

WI - LAKE MICHIGAN - Milwaukee Harbor - Chart 14924

From September 16 through **September 23, 2024**, between the hours for 0700 and 1900, daily one leaf of the North Sixth Street Bridge at Mile 1.37 over the Menomonee River will be secured to masted navigation while a 40-foot by 40-foot barge works under that leaf to replace the center locks. The barge will move to accommodate larger vessels with a 3-hour advance notice provided directly to the barge on VHF-FM Marine Channel 16. [36/24]

WI - LAKE MICHIGAN - Milwaukee Harbor - Chart 14924

From September 23 through **September 27, 2024**, between the hours for 0700 and 1900, daily one leaf of the Kinnikinnic Avenue Bridge at Mile 1.67 over the Kinnikinnic River will be secured to masted navigation while a 40-foot by 40-foot barge works under that leaf to replace the center locks. The barge will move to

accommodate larger vessels with a 3-hour advance notice provided directly to the barge on VHF-FM Marine Channel 16.

[36/24]

LAKE MICHIGAN – Sturgeon Bay Ship Canal – Green Bay – Fox River – Wolf River

WI - LAKE MICHIGAN - Green Bay - Chart 14918

From December 1, 2026, through March 31, 2027, the Tilleman Memorial Bridge at mile 2.27 over the Fox River will be secured to masted navigation. Vessels able to pass under the bridge without an opening may do so at any time.

[49/23]

*****REVISED****

WI - LAKE MICHIGAN - Fox River - Chart 14916

from October 8, 2026, through **April 8, 2027**, the Wisconsin Street Bridge at mile 56.72 over the Fox River will be secured to masted navigation and scaffolding that hangs approximately 4-feet will be installed under the bridge. Vessels able to pass under the bridge safely, without an opening may do so at any time. [02/24] [03/24]

WI - LAKE MICHIGAN - Fox River - Chart 14918

From September 9, through **October 3, 2024**, between the hours of 0700 and 1700, every weekday, inspectors will be using Snooper vehicles under the Tower Drive / Leo Frigo Bridge at mile 0.41 over the Fox River. Spotters will warn of approaching vessels and move the manlift to allow vessels to pass. [27/24]

WI - LAKE MICHIGAN - Fox River - Chart 14918

On **September 28, 2024**, between the hours of 0800 and 1000 the Racine Street Bridge at Mile 37.91 over the Fox River will be secured to masted navigation in conjunction with the 44th Annual Grunski Runski. Vessels able to pass under the bridge without an opening may do so at any time.

[29/24]

WI - LAKE MICHIGAN - Sturgeon Bay Ship Canal - Chart 14919

From October 14 through **October 31, 2024**, between the hours of 0700 and 1600, Monday through Thursday, the Michigan Street Bridge at Mile 4.3 over the Sturgeon Bay Ship Canal will be secured to masted navigation due to maintenance. Vessels able to pass under the bridge without an opening may do so at any time. There will be an opening at noon each day for vessels waiting at the bridge.

[32/24]

LAKE SUPERIOR

WI - LAKE SUPERIOR – Duluth-Superior Harbor – Chart 14975

From June 1, 2025, through **October 1, 2025**, scaffolding will be installed that hangs approximately 10-feet below low steel of the bridge. Two 40-foot by 60-foot barges will be making repairs to the bridge piers, these barges will move as needed and can be contacted on VHF-FM Marine Channel 16. [36/24]

RAINY LAKE, RAINY RIVER, LAKE OF THE WOODS, WISCONSIN RIVER, MISSISSIPPI RIVER, & RED RIVER OF THE NORTH

+ Denotes project entered in USAIMS

Commander
Ninth Coast Guard District

1240 E 9th St Cleveland, OH 44199 Staff Symbol: (dpb) Phone: (216) 902-6086

Email: william.b.stanifer@uscg.mil

30 August 2024

PUBLIC NOTICE 09-02-24

All interested parties are herein notified that the Commander, Ninth Coast Guard District, has received application materials dated 12 March 2024 from the New York State Department of Transportation (NYSDOT) for approval of location and plans for the replacement of a bridge over a navigable waterway of the United States.

BRIDGE, WATERWAY AND LOCATION: Route 34 Bridge, Bridge E-83, across the Erie Canal, mile 188.87, near the Towns of Brutus and Cato in Cayuga County, New York.

CHARACTER OF WORK: NYSDOT proposes to replace the existing fixed bridge with a fixed bridge on a different location and alignment. The existing bridge is a fixed five-span multi-girder steel structure. It is 626.00-feet long back-to-back of each abutment, has an out-to-out width of 35.50-feet, and provides vertical and horizontal clearances as described below. It carries two traffic lanes, one in each direction. The proposed replacement bridge would be a fixed three-span multi-girder steel structure. It would be 680.75-feet long back-to-back of each abutment, have an out-to-out width of 44.167-feet, and provide vertical and horizontal navigational clearances as described below. It would carry one lane of traffic and one shoulder in each direction. The centerline of the proposed replacement structure would be shifted eastward by approximately 7.00-feet.

Prior to construction, NYSDOT would implement a traffic detour plan that would include signage notifying motorists and pedestrians and would utilize State Routes 31, 38, and 370. Vehicular and pedestrian traffic would be able to cross the Erie Canal at the Bonta Bridge Road / County Road 14 Bridge, Bridge E-81, across Mile 186.60 to the east. These detours would remain in place while NYSDOT removes the existing structure and completes construction the proposed replacement structure, which would occur between approximately December 2024 to March 2025. During this period, NYSDOT would construct temporary cofferdams on each bank of the Erie Canal to facilitate removal of the existing bridge's in-water piers and construction of the proposed replacement bridge's piers. These cofferdams would not interfere with navigation on the Erie Canal, and they would be removed upon completion of construction of the proposed replacement structure. Continuity of navigation would be maintained during the removal of the existing structure and construction of the proposed replacement bridge.

The purpose and need of the proposed project is to address and mitigate structural deficiencies on the existing bridge. If not addressed, these deficiencies would prevent the continuous safe and unrestricted crossing of vehicles across the Erie Canal. The proposed replacement is designed to provide long-term mitigation for those deficiencies while simultaneously respecting the current and prospective needs of navigation on the Erie Canal.

MINIMUM NAVIGATIONAL CLEARANCES:

The proposed replacement bridge would have clearances as described in the table below. These clearances are an increase from current clearances over this section of the waterway at or near this mile. The temporary cofferdams would no have no effect on vertical navigational clearance and would increase the horizontal clearance upon removal of the existing structure's piers.

	Existing	Proposed	Temporary Cofferdams
Vertical	25.30-feet throughout the entire width of the navigation channel.	25.64-feet throughout the entire width of the navigation channel.	25.30-feet throughout the entire width of the navigation channel.
Horizontal	206.00-feet between pier faces, normal to the axis of the navigation channel, with the center 154.00- feet designated as the navigational channel	261.00-feet bank-to- bank with the center 154.00-feet designated as the navigational channel.	255.00-feet between cofferdam faces, normal to the axis of the navigation channel, with the center 154.00-feet designated as the navigational channel.

Datum: All are based upon Low Water Datum (LWD), elevation 374.00-feet, Barge Canal Datum (BCD), and referenced to elevation 337.55-feet, BCD.

ENVIRONMENTAL CONSIDERATIONS:

The Federal Highway Administration (FHWA) is the lead Federal agency for satisfying the requirements of the National Environmental Policy Act (NEPA). FHWA is acting on behalf the United States Coast Guard for all environmental control laws. It is anticipated that would FHWA classify the project as a Categorical Exclusion (CATEX) for Federal-aided highway project. FHWA's determination is forthcoming. The U.S. Coast Guard has tentatively determined that the proposed action would not have a significant impact for the purposes of NEPA for the project.

It is anticipated that Water Quality Certification (WQC) in accordance with Section 401 of the Clean Water Act, as amended, is to be determined by the United States Army Corps of Engineers (USACE) and the New York State Department of Environmental Conservation (NYSDEC). The application indicates that project would be authorized under Transportation Regional General Permit 1 for transportation-related construction activities as agreed to by USACE New York and Buffalo Districts, NYSDOT, the New York State Thruway Authority (NYSTA), and the New York State Canal Corporation (NYSCC) dated 23 November 2021. (TRGP-1). It is further anticipated that WQC would be granted in accordance with the programmatic Section 401 WQC issued by NYSDEC on 14 February 2020. A separate WQC determination from NYSDEC with specific regard to a Coast Guard bridge permit is forthcoming.

The application states that there are no expected permanent wetland impacts under the proposed scope of work. However, the project may require temporary fills within Waters of the United

States (WOTUS) for dewatering of the worksite. The Coast Guard defers to USACE regarding federal wetlands impact determinations and NYSDEC for state wetlands impact determinations. Their determinations are forthcoming.

The project site lies outside of any designated Coastal Zone Management areas.

The proposed bridge, cofferdams, and causeways would be located within the floodplain. This portion of the Erie Canal is designated as a Zone AE regulatory floodway. The 100-year flood elevation is 382.28-feet, BCD. The elevation of the low member of the proposed replacement structure's navigation span is 399.64-feet, BCD. Approximately 1,776 cubic yards of fill material would be placed below the 100-year flood elevation for the project for construction of cofferdams and the proposed replacement bridge's piers.

SOLICITATION OF COMMENTS:

Mariners and waterway users are requested to comment on the proposed navigation clearances, placement of a bridge protective system and other navigational safety issues, including the need for clearance gauges, extent of nighttime navigation to determine the need for bridge lighting, and operating schedules or regulations. Interested parties are requested to express their views, in writing, on the proposed bridge project including its possible impacts to navigation. Comments should be of sufficient detail to establish a clear understanding of reasons for support or opposition to the proposed replacement.

We will forward comments of an environmental nature such as those regarding wildlife refuges, public parks, historic sites, wetlands, floodplain issues, air, water quality, environmental justice, etc. to FHWA. Comments will be received for the record at the address noted in the header or via email to michael.o.walker2@uscg.mil through 4 October 2024.

Map of location and plans attached.

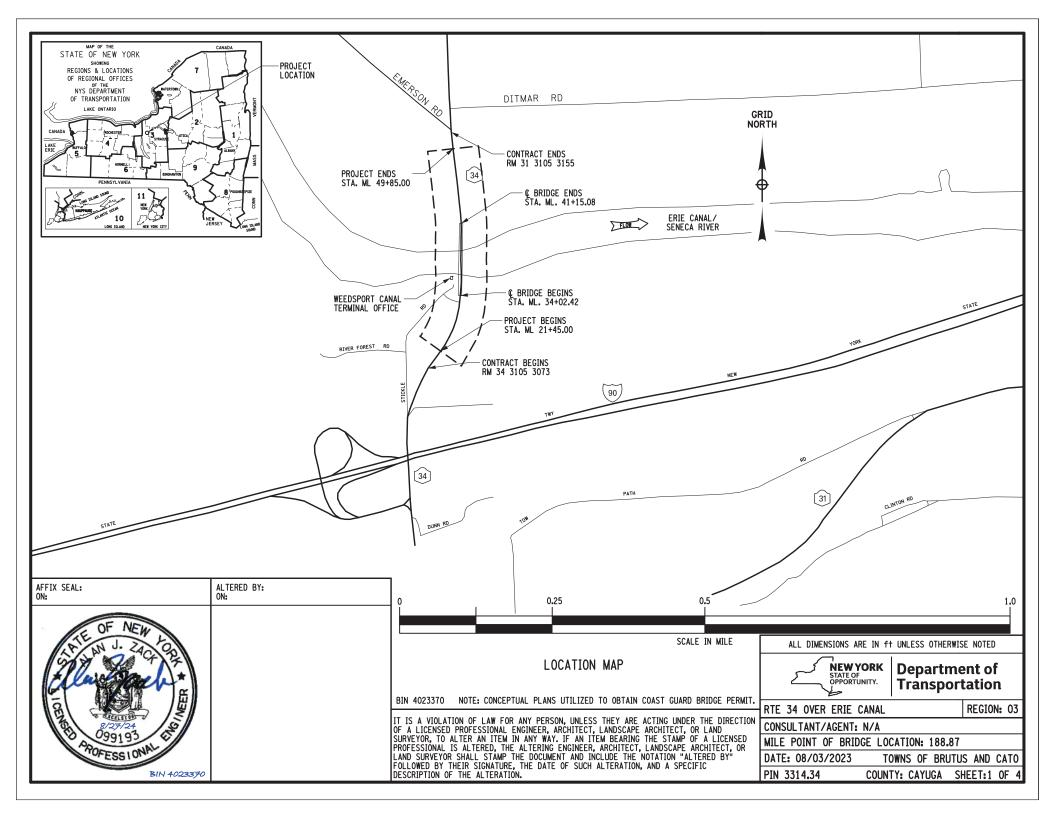
STANIFER.WILL Digitally signed by LIAM.B.105398 53987350

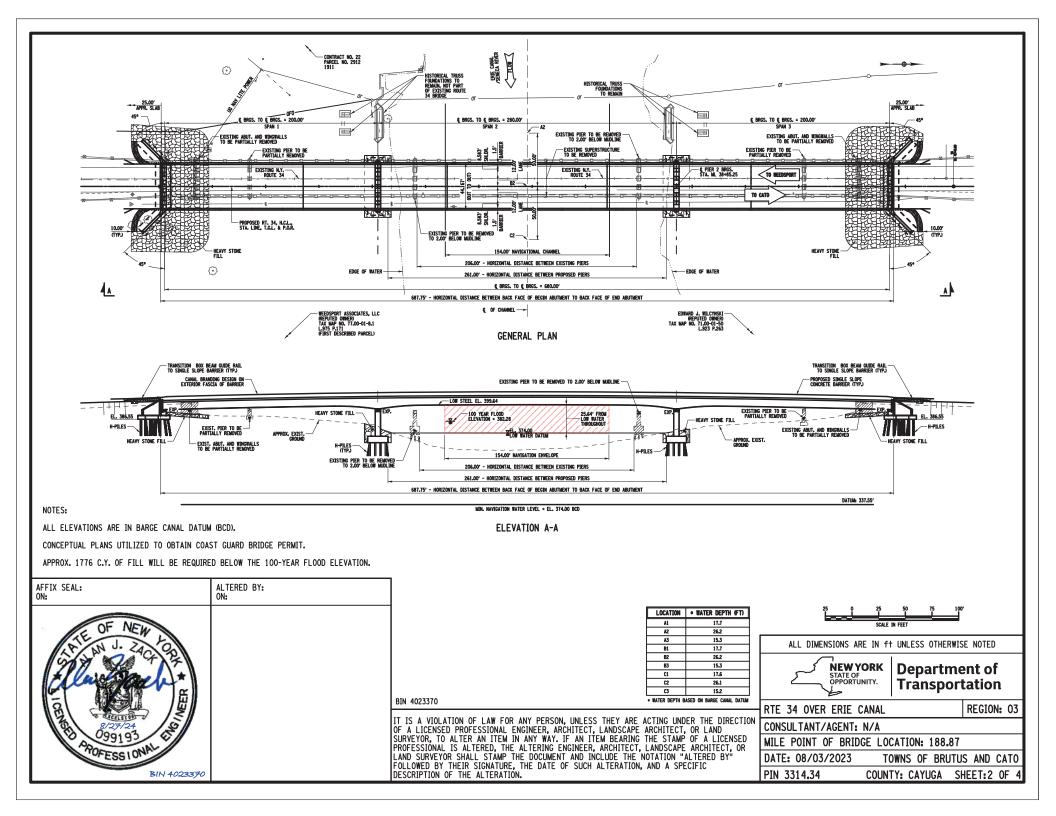
7350

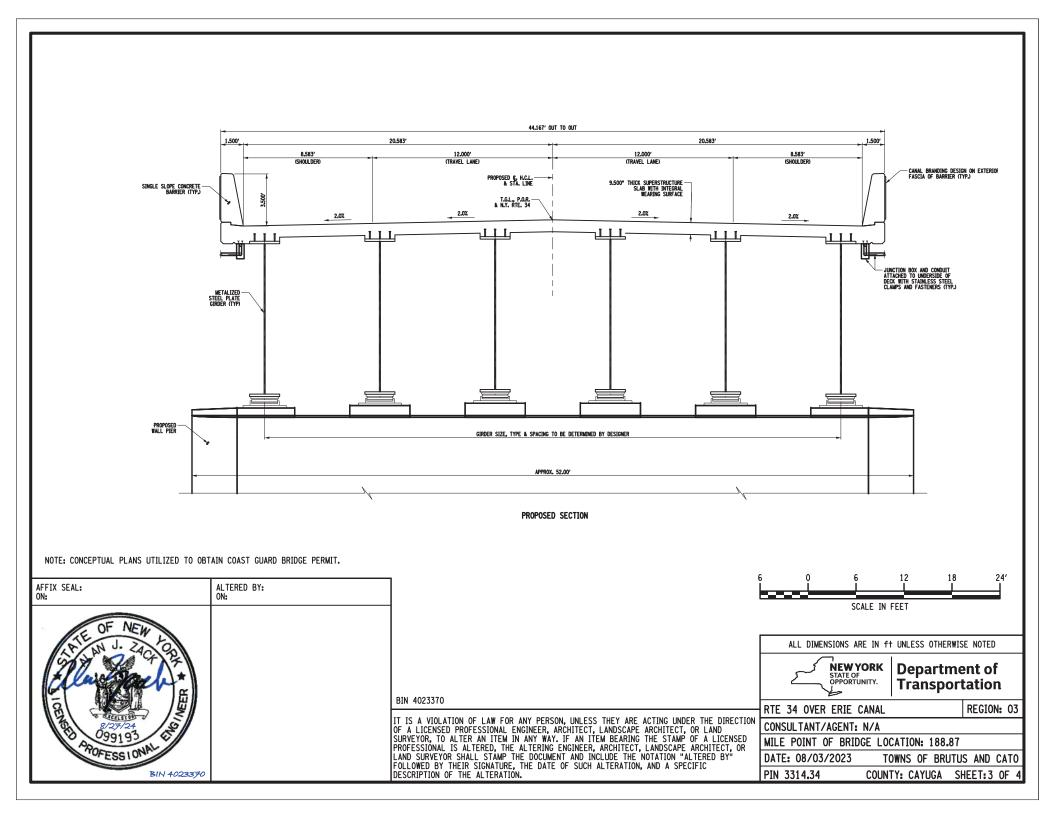
W. B. STANIFER Chief, Bridge Branch U.S. Coast Guard By Direction

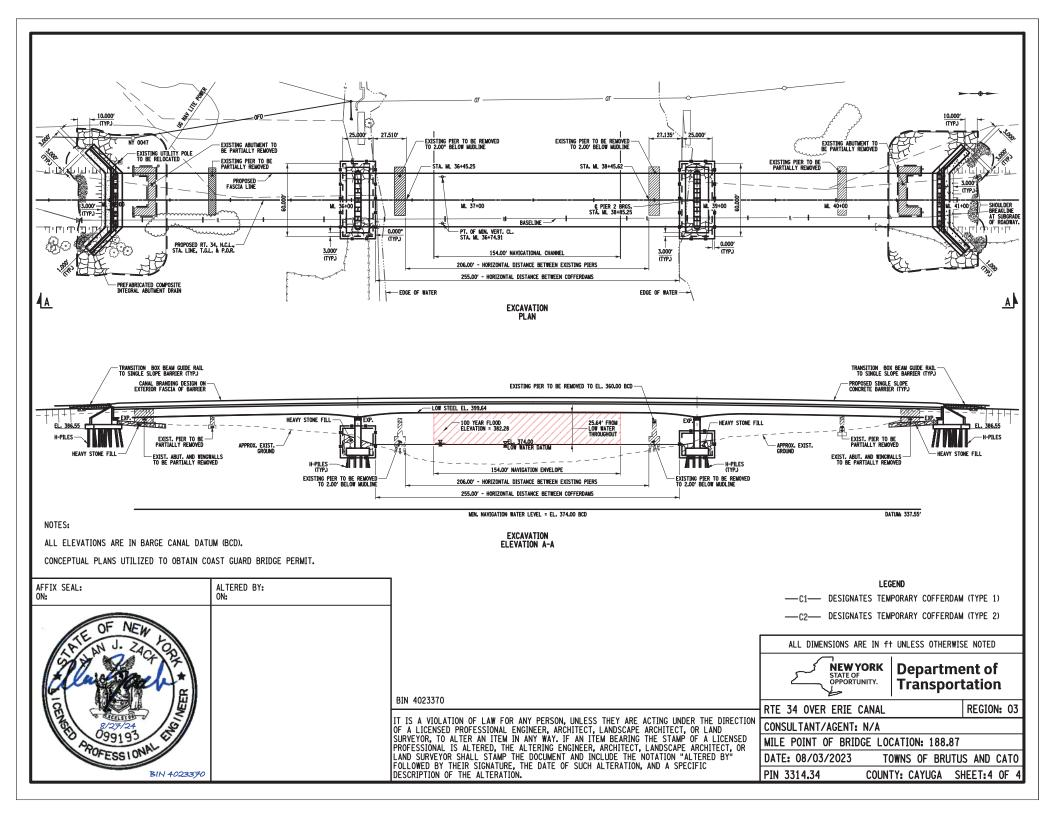
STANIFER.WILLIAM.B.10

Date: 2024.08.30 10:32:51 -04'00'









(Revised 04/23) NINTH DISTRICT DRAWBRIDGE SIGNALS OR OPERATIONAL DELAYS FORM

Ninth Coast Guard District	NOTE: Reports of Delay will be processed only when all items
1240 E. 9 th Street – Room 2047b	are fully addressed and reports submitted within 15
Cleveland, Ohio 44199-2060	days of reported delay / difficulty. Attach additional
Phone: (216) 902-6087	sheets if necessary.
Fax: (216) 902-6088 E-Mail: William.B.Stanifer@uscg.mil, _ I	Lee.D.Soule@uscg.mil, and Michael.O.Walker2@uscg.mil
CONFIDENTIALITY, Places should be as if you	
	u wish to keep names of vessels and persons confidential
	ESSEL NAME:3INBOUNDOUTBOUND
·	You must provide the following from Coast Pilot 6.***)
	5. WATERWAY
6. MILE MARKER	
	DGE? 8. DID YOU SIGNAL FOR AN OPENING AT THAT TIME?
9. HOW DID YOU SIGNAL?	Sound signal (Whistle, horn, megaphone, hailer, etc.)
(Check all that apply)	Uisual signal (Flag or Light)
	Radio telephone (Specify Frequency)
10. WHEN DID THE BRIDGE REPLY?	11. WHAT DID THE DRAWTENDER SAY?
	IDGE AFTER YOUR ARRIVAL? PLEASE PROVIDE DETAILS INCLUDING TIMES, WHAT YOU
SAID, AND WHAT THE BRIDGE SAID?	
13. WHAT TIME DID THE BRIDGE OPEN?	14. WHAT TIME DID YOU START THROUGH?
	16. WHAT ACTIONS DID YOU TAKE WHILE YOU WAITED FOR THE BRIDGE TO
	ers, return to dock)?
or EN (e.g. tie up, noid position, use timuste	.is, recuir to docky:
17 DESCRIBE ANY WEATHER OR WATER CO	DNDITIONS THAT AFFECTED MANUEVERABILITY WHILE YOU WAITED?
18. DESCRIBE WHETHER ANY PEDESTRIANS	, VEHICLES, OR TRAINS WERE STOPPED ON THE BRIDGE OR CROSSING THE BRIDGE?
	,
19. PROVIDE ANY ADDITIONAL INFORMATION	ON YOU THINK WOULD BE HELPFUL?
20. YOUR NAME, E-MAIL, PHONE NUMBER,	, AND ADDRESS:

(Revised 04/23) NINTH DISTRICT DRAWBRIDGE SIGNALS OR OPERATIONAL DELAYS FORM – ADDITIONAL INFORMATIION PAGE		
TO: Commander (dpb) Ninth Coast Guard District 1240 E. 9 th Street – Room 2047b Cleveland, Ohio 44199-2060 Phone: (216) 902-6087 Fax: (216) 902-6088 E-Mail: William.B.Stanifer@uscg.mil, Lee.D.So	DATE:	
PLEASE USE THIS FORM TO PROVIDE ANY ADDITION	NAL INFORMATION?	
VOUR MANE E MAN BUONEMUNTER AND THE		
YOUR NAME, E-MAIL, PHONE NUMBER, AND ADDRI	£55:	



CHANNEL OBSTRUCTION REPORT U.S. Army Corps of Engineers – Buffalo District

PROJECT NAME: Cuyahoga River

DATE OBSERVED: 12/07/2023

CREW: D. Banning, D. Bognar

LATTITUDE: 41° 29' 23.1785" N LONGITUDE: 81° 41' 54.1661" W

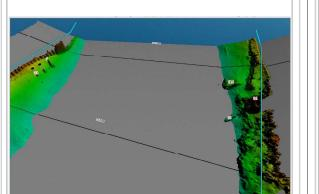
OBJECT: Multiple unknown

SURVEY DATA



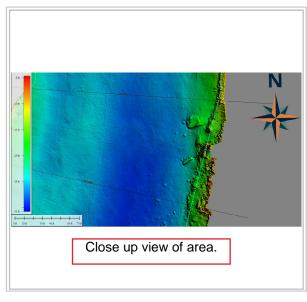
Multiple objects along easterly edge of Federal Channel between Sta. 211+00 & 213+00. Object Depths shown in red. Federal Channel shown in cyan.

View: NE down channel line



3D view of channel bottom showing only areas that are shoaler than project depth of 23ft.

Hypack Channel View



Waterway Analysis and Management System Survey Name of Waterway: User Information Commercial User Recreational User Number of years in the maritime industry or number of years using this waterway: Number of transits in the waterway per year: _____ Number of night transits of waterway: _____ Start: _____End:____ Seasonal Dates: Name of Vessel: Net Tons: Bridge Height of Eye: Cargo Carried: Navigational tools used: (ECDIS/ECPINS, GPS, DGPS, VISUAL, RADAR)_____ What area do you believe is the most dangerous or difficult to navigate:_____ Are the floating aids to navigation (lighted and unlighted buoys) adequate for this waterway:

Are the fixed aids to navigation (lights, ranges, lighthouses, daybeac adequate for this waterway:	
Are the year round and lighted ice buoys adequate:	
Are there buoys that you feel should be changed to fixed aids to nav	igation?
Are there any buoys that could be eliminated from this waterway:	
Are there any buoys with sound signals that the bell or gong could b removed:	e
Are there any areas that require additional aids to navigation in this waterway:	
Do the nautical charts, Coast Pilot, and Light List meet your needs for waterway:	or this

Any addition comments on this waterway:	

Thank you for taking time to comment on this waterway. Your input as a mariner very valuable to the U. S. Coast Guard in evaluating waterways to make them safe and as easily navigable as possible. Please feel free to contact D09-DG-District-D9-ATON-Support@uscg.mil with any other questions or concerns about any aids to navigation in the Great Lakes. The survey can be mailed to:

Commander (dpw-2) Ninth Coast Guard District 1240 East Ninth Street Cleveland, Ohio 44199